

If calling, please ask for Democratic Services

Toitū Te Whenua Parks Network Plan 2020-30 Hearing Subcommittee

Monday 23 November 2020, 9.30am

Council Chamber, Greater Wellington Regional Council, Level 2, 15 Walter Street, Te Aro, Wellington

Members

Cr Gaylor (Chair) Cr Brash

Cr Connelly Cr Lamason

Cr Nash

Recommendations in reports are not to be construed as Council policy until adopted by Council

Toitū Te Whenua Parks Network Plan 2020-30 Hearing Subcommittee

Monday 23 November 2020, 9.30am

Council Chamber, Greater Wellington Regional Council, Level 2, 15 Walter Street, Te Aro, Wellington

Public Business

No.	Item	Report	Page
1.	Apologies		
2.	Conflict of interest declarations		
3.	Process for considering submissions and feedback on the draft Toitū te Whenua Parks Network Plan 2020-30	20.427	3
4.	Draft Toitū te Whenua Parks Network Plan 2020-30	20.430	9

Toitū te Whenua Parks Network Plan Hearing Subcommittee 23 November 2020 Report 20.427



For Information

PROCESS FOR CONSIDERING SUBMISSIONS AND FEEDBACK ON THE DRAFT TOITŪ TE WHENUA PARKS NETWORK PLAN 2020-30

Te take mō te pūrongo Purpose

1. To inform the Toitū te Whenua Parks Network Plan 2020-30 Hearing Subcommittee (the Subcommittee) of the process for considering submissions on the draft Toitū te Whenua Parks Network Plan 2020-30 (the draft Plan).

Te tāhū kōrero Background

- 2. At its meeting on 25 June 2020 Council approved the draft Plan for consultation.
- 3. At its meeting on 15 October 2020 the Environment Committee established the Subcommittee to consider and hear submissions and feedback on the consultation documents for the draft Plan. The Subcommittee's Terms of Reference (Attachment 1) sets out the Subcommittee's roles and responsibilities.

Public consultation

4. This hearing completes the public consultation phase for the draft Plan. The consultation period was open from 18 August to 23 October 2020.

Principles of consultation

- 5. There are six principles of consultation set out in the Local Government Act 2002. One of these principles is that views presented to a local authority should be accepted with an open mind, and should be given due consideration by the local authority, in making a decision.
- 6. The Subcommittee should also take into account that persons who wish to have their views on the decision or matter considered by the local authority should be provided with a reasonable opportunity to present those view to the local authority.
- 7. It is consistent with best practice that members should be present for the substantial part of the hearing and deliberations in order to participate in the decision-making of the Subcommittee.

Te tātaritanga Analysis

Submissions and feedback received

- 8. Greater Wellington received 390 written submissions on the draft Plan.
- 9. The written submissions have been distributed to members of the Subcommittee as attachments to Report 20.430 Draft Toitū Te Whenua Parks Network Plan 2020-30. It is suggested that written submissions are taken as read by the Subcommittee, and that the Subcommittee members only discuss those submissions on which they want to make a particular comment.
- Feedback from the community was obtained through the Have Your Say website, together with a number of written submissions received via direct mail. Analysis on this feedback is detailed in Draft Toitū Te Whenua Parks Network Plan 2020-30 (Report 20.430).

Oral presentation process

- 11. The purpose of the hearing is to hear oral presentations in support of written submissions. At the time of writing this report 87 submitters have confirmed that they wish to be heard. There are 64 submitters scheduled to speak to their submissions on Monday 23 November 2020, and 23 scheduled to speak on Wednesday 25 November 2020. A hearing schedule will be provided to Subcommittee members, with a final version available on the day of the hearing.
- 12. Submitters have been allocated five minutes to speak. This time allocation is the same for individuals and those speaking on behalf of organisation. The five minutes also includes time for the Subcommittee to ask questions.
- 13. One submitter has asked that their written submission and oral presentation are kept confidential. This submitter will be heard at the conclusion of the public hearing on 23 November 2020, with the public excluded.
- 14. It is proposed that deliberations commence following the hearing of oral presentations.

Consideration of issues raised in submissions and feedback

15. The Subcommittee must consider all written submissions, regardless of whether the submitter spoke to it. The Subcommittee must also consider all of the feedback that was received on the consultation document.

Ngā tūāoma e whai ake nei Next steps

- 16. The Subcommittee will need to prepare a report to Council, setting out its recommendations on the adoption of the draft Plan.
- 17. Each person who made a submission or provided feedback and who provided a contact address will, subsequent to Council adopting the draft Plan, receive a response outlining Council's decision, and any key changes.

18. A press release will be published, outlining Council's decision and any key changes, and be made available on Greater Wellington's website.

Ngā āpitihanga Attachment

Number	Title
1	Toitū te Whenua Parks Network Plan 2020-30 Hearing Subcommittee Terms
	of Reference

Ngā kaiwaitohu Signatories

Writer	Lucas Stevenson – Kaitohutohu/Advisor, Democratic Services	
Approvers	s Alex Smith – Kaitohutohu Matua/ Senior Advisor, Democratic Services	
	Francis Ryan – Kaiwhakahaere Matua/Manager, Democratic Services	
	Luke Troy – Kaiwhakahaere Matua Rautaki/General Manager Strategy	

He whakarāpopoto i ngā huritaonga Summary of considerations

Fit with Council's roles or with Committee's terms of reference

The Subcommittee was established to hear submitters speak to their submissions on the draft Toitū Te Whenua Parks Network Plan 2020-30. This report sets out the processes for the Subcommittee to hear and consider all submissions.

Implications for Māori

There are no direct implications for Māori arising from this report; however, Māori and mana whenua have provided feedback on the draft Plan, and have a vested interest in the how the parks are managed.

Contribution to Annual Plan / Long Term Plan / Other key strategies and policies

The report sets out the process for the Subcommittee to consider submissions on the draft Plan, for adoption.

Internal consultation

The Strategic and Corporate Planning department was consulted.

Risks and impacts - legal / health and safety etc.

There are no known risks arising from this report.

Toitū Te Whenua Parks Network Plan 2020-30 Hearing Subcommittee Terms of Reference

Toitū Te Whenua Parks Network Plan 2020-30 Hearing Subcommittee

(A subcommittee of the Environment Committee)

1 Purpose

To hear and consider submissions made on the Draft Toitū Te Whenua Parks Network Plan 2020-30, and recommend to Council any amendments.

2 Powers

The Draft Toitū Te Whenua Parks Network Plan 2020-30 Hearing Subcommittee has the power to:

- Consider both the written and oral submissions, and any other consultation material on the Draft Toitū Te Whenua Parks Network Plan 2020-30.
- Seek clarification from Council officers on any technical matters.
- Develop recommendations on amendments, if any, to the Draft Toitū Te Whenua Parks Network Plan 2020-30 for consideration by Council.

3 Responsibilities

The Draft Toitū Te Whenua Parks Network Plan 2020-30 Hearing Subcommittee shall ensure that:

- The hearing and consideration process is carried out in a way that is effective and timely;
- Submitters are provided with the best possible opportunity to be heard in support of their submission;
- Hearing Subcommittee members receive submissions with an open mind and give due consideration to each submission;
- The decision making process is robust and transparent.

4 Members

The members of the Toitū Te Whenua Parks Network Plan 2020-30 Hearing Subcommittee are:

- Councillor Jenny Brash
- Councillor Ros Connelly
- Councillor Penny Gaylor
- Councillor Prue Lamason
- Councillor Thomas Nash

5 Chair

The Chair is Councillor Penny Gaylor

6 Quorum

Half of the members of the Toitū Te Whenua Parks Network Plan 2020-30 Hearing Subcommittee

7 Meeting procedures

- All members have equal speaking rights and a deliberative vote.
- The Chair has a deliberative vote and, in the case of an equality of votes, has a casting vote.
- Members must be present for the substantial part of the hearing and deliberations in order to participate in the decision-making of the Hearing Subcommittee.
- Submitters may speak to their submission by remote participation.

8 Duration of Subcommittee

The Subcommittee is deemed to be dissolved at the end of the decision-making on the Toitū Te Whenua Parks Network Plan 2020-30.

Toitū Te Whenua Parks Network Plan Hearing Subcommittee 23 November 2020 Report 20.430



For Decision

DRAFT TOITŪ TE WHENUA PARKS NETWORK PLAN 2020-30

Te take mō te pūrongo Purpose

1. To advise Toitū te Whenua Parks Network Plan Hearing Subcommittee (the Subcommittee) of the submissions received on the draft Toitū Te Whenua Parks Network Plan 2020-30 (draft Plan).

He tūtohu

Recommendations

That the Subcommittee:

- Considers the submissions on the draft Plan (Attachments 1 and 2), together with the officer comments (Attachment 3) in determining its findings and recommendations to Council.
- 2 Recommends to Council changes to the draft Plan as agreed by this Committee.

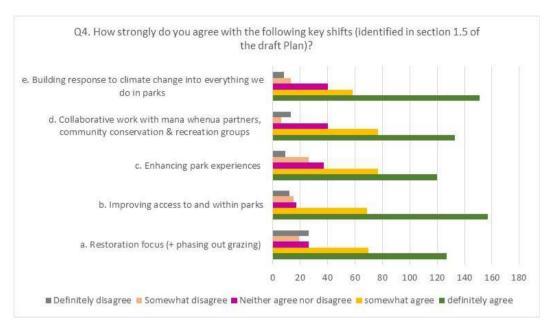
Te tāhū kōrero Background

- 2. The development of the management plan and consultation process encompassing hearings for public submissions is set out in the Reserves Act 1977 and outlined in Establishment of the Toitu Te Whenua Parks Network Plan 2020-30 hearing subcommittee (Report 20.372).
- 3. Consultation on the draft Toitū Te Whenua Parks Network Plan commenced on 18 August 2020 and concluded on 23 October 2020.
- 4. Greater Wellington received a total of 390 submissions; 265 of these were received via Greater Wellington's website 'Have your say' and 125 through the parks planning email address.
- 5. The principles of consultation, set out in section 82 of the Local Government Act 2002, apply to the submission process.

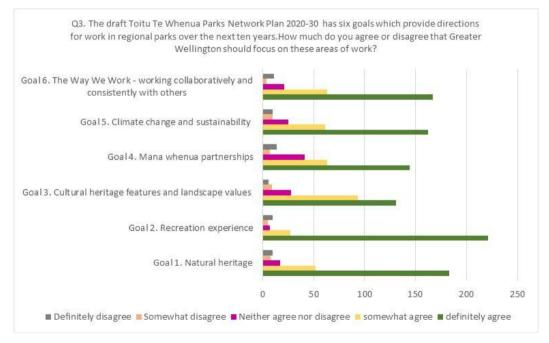
Te tātaritanga Analysis

6. Overall, submissions indicate a high level of support for the 'key shifts' identified in the draft Plan and its six Goals.

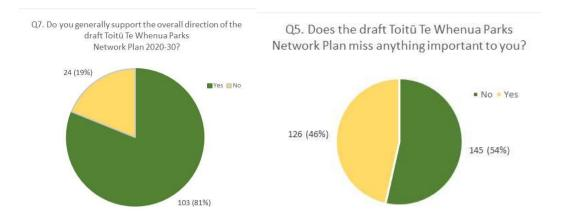
- 7. The Goals relate to natural heritage, visitor experience, historic heritage and landscape, mana whenua partnerships and climate change. The two latter goals reflect the need to focus on and improve our work in responding to climate change and in working alongside our mana whenua partners so that their aspirations for parks and māramatanga is integrated into our day-to-day park management approach.
 - Submissions received via the 'Have your say' website responded to five core questions, two open ended, the others quantitative. The questions were:
 - a The draft Toitū Te Whenua Parks Network Plan 2020-30 has six goals which provide directions for work in regional parks over the next ten years. How much do you agree or disagree that Greater Wellington should focus on these areas of work? The Likert scale response is graphed in summary below.
 - b The draft Toitū Te Whenua Parks Network Plan 2020-30 has six goals which provide directions for work in regional parks over the next ten years. How much do you agree or disagree that Greater Wellington should focus on these areas of work? The Likert scale response is graphed in summary below.
 - c Does the draft Toitū Te Whenua Parks Network Plan miss anything important to you? If yes, what should be added or changed and why? This allowed an open ended response.
 - d Do you generally support the overall direction of the draft Toitū Te Whenua Parks Network Plan 2020-30? This was a Yes/No question and overall respondent response is graphed below.
 - e Do you have any other general feedback for Greater Wellington about the draft Toitū Te Whenua Parks Network Plan 2020-30? This allowed an open ended response.
- 8. The summary of 'Have your say' survey responses is illustrated in the table below for the key shifts and goals (Attachment 1). Submissions received via the parks planning email address are attached as Attachment 2.
- 9. Submitter responses to 'Key shifts' indicate that improving access to and within parks is the most highly supported, followed by response to climate change.



10. Responses to the draft Plan Goals indicates that recreation experience is most highly supported, followed by natural heritage, which closely aligns with the core purpose of regional parks and forests.



11. The 'Have your say' survey asked if submitters supported the overall draft Plan and if they thought it missed anything important. Not all submitters responded to these questions but those that did indicated a high level of support for the draft Plan. Many provided details of what should be changed or added and why.



- 12. Submissions received via both channels varied from little detail to lengthy analysis of the draft Plan. Submissions were received from many individuals, interest groups, mana whenua and organisations. They show that there a wide interest in use and management of regional parks and forests and range of perspectives.
- 13. Goals and key shifts overlap and support each other and have received a high level of public support. The draft Plan theme of 'everything is connected' and vision for 'restoring healthy ecosystems for the benefit of people and nature', 'he waka eke noa' (we're all in this together moving forward), is endorsed through both feedback channels.

Submission commentary

- 14. A number of submissions from mana whenua partners were received and reflect ongoing close relationships in day to day park management work and implementation of the Plan.
- 15. Many submitters congratulated Greater Wellington on the draft Plan, particularly in relation to climate change action and reflecting the key concerns raised in public feedback during the initial consultation period. This support was also reflected in submissions from mana whenua, Territorial Authorities and central government agencies.
- 16. Some submitters suggested a more urgent response to climate change action and improving public access and suggested changes to the short, medium or long term priorities relating to particular recreation activity improvements. Other submitters preferred to see minimal change in parks, liking things the way they are now.
- 17. Many submissions from groups and organisations sought recognition as stakeholders for particular parks or actions in the draft Plan. This reinforces the significance and importance of draft Plan goal six Mahi Tahi / The Way We Work in achieving other Plan goals based on values of 'collaboration and empowerment in the way we work with others, sharing common goals based on access and equity'. It also illustrates the high level of public ownership people have in their parks.
- 18. A petition of 699 signatures was received and is identified in Attachment 1 as submission number 113. The petition asks Greater Wellington to 'Restore all the Queen Elizabeth Park wetlands', not graze or farm peat land, and rewet 'up to 200ha as soon possible'.

Draft Plan changes

- 19. Attachment 3 summarises each submission and makes officer recommendations for changes to the draft Plan based on alignment with its goals and overarching policy directions.
- 20. No substantive changes to the direction of the draft Plan are recommended. However, a range of minor edits are recommended, as a result of the public consultation process. Many submissions were focused on particular details of the draft Plan and this is reflected in the changes recommended.
- 21. A number of submissions indicated that the draft Plan emphasis on walking/ tramping, hunting and horse riding activities was insufficient. Additional new text has been drafted to address this concern and is detailed in Attachment 3, along with additional stakeholder references to each group.
- 22. Two recreation related actions in the draft Plan were the topic of many submissions and discussions during consultation 'drop in and chat' sessions. These were:
 - a A proposal for a horse riding 'permit' to facilitate easier access across parks. Rewording of the action from 'permit' to 'access pass or system' for horse riders is proposed to better reflect the intention of facilitating easy access.
 - b Recreation hunting in East Harbour, Northern Forest to be phased out by 2025. A large number of submissions were received from the hunting community in favour of no change to the current hunting permit arrangements which allow for deer hunting by ballot annually during the roar period (March to May) and pig hunting from May to October. Officers recommend that the action to phase out hunting in the Northern Forest is removed. Action 222 in the draft Plan allows for investigating changes in future via community consultation processes in future.
- 23. Attachment 3 also identifies a small number of changes recommended by officers to draft Plan Policies and Rules. Changes proposed are identified with a rationale in the submission summary section and relate to riparian setbacks for Battle Hill grazing activities and plantation forests in parks. The proposed Rule changes reflect public submissions for more camping access and ensuring consistency with Park Bylaws for native fish related activities.
- 24. The Whaitua Te Whanganui-a-Tara Committee also provided feedback to parks planners and asked that their Kawa statement is included in the final Plan. This can be accommodated along with the equivalent for Te Awarua-o-Porirua Whaitua.

Te huritao ki te huringa o te āhuarangi Consideration of climate change

- 25. The matter for decision in this report was considered by officers in accordance with the process set out in Greater Wellington's *Climate Change Consideration Guide*.
- 26. Many submitters sought that Greater Wellington respond more urgently to climate change including accelerating restoration activities (Attachments 1 and 2).

Ngā tikanga whakatau Decision-making process

- 27. The matter requiring decision in this report was considered by officers against the decision-making requirements of Part 6 of the Local Government Act 2002.
- 28. Three submissions were received from Greater Wellington officers not involved in preparation of the draft Plan and are identified. Submissions received from people associated with or holding Greater Wellington grazing licences are also identified.

Te hiranga Significance

29. This matter is considered to be of high significance and has followed the consultation process required under the Reserves Act 1977 and Local Government Act 2002. There was a high level of public interest expressed through 390 public submissions on the draft Plan.

Te whakatūtakitaki Engagement

- 30. A range of engagement activities were undertaken during the two-month public consultation process.
- 31. Engagement activities included public notice in newspapers and advertising, multiple notifications to the 700 plus people on the parks planning database, information on the website, public drop in and chat sessions for each park, information notices in park entrances and handing out information flyers to the public at the Porirua Railway Station.
- 32. Each submission was acknowledged when received.
- 33. As required by the Reserves Act 1977, submitters will receive a copy of the report identifying the recommendations of the Subcommittee and final Plan agreed by the Council.

Ngā tūāoma e whai ake nei Next steps

- 34. Based on Subcommittee recommendations, the final draft Plan will then be prepared for Council approval at its meeting on 10 December 2020.
- 35. Submitters will then be notified.

Ngā āpitihanga Attachments

Number	Title
1	Have your say submissions
2	Parks planning email submissions
3	Summary of submissions and officer advice

Ngā kaiwaitohu Signatories

Writers	Fiona Colquhoun – Parks Planner		
	Katharina Achterberg – Parks Planning officer		
Approvers	Tracy Plane – Manager Corporate and Strategic Planning		
	Luke Troy – General Manager Strategy		

He whakarāpopoto i ngā huritaonga Summary of considerations

Fit with Council's roles or with Committee's terms of reference

The Subcommittee was established to hear and consider submissions on the draft Plan, and recommend any amendments to Council.

Implications for Māori

Mana whenua expressed values are reflected in the draft management plan and have a key role in development implementation of it.

Contribution to Annual Plan / Long Term Plan / Other key strategies and policies

Implementation of the management plan will be through long term plan and annual plan processes.

Internal consultation

Officers in the Democratic Services department, and the Environment and Strategy groups were consulted about this report and proposed process.

Risks and impacts - legal / health and safety etc.

Matters raised in the public hearing by submitters may be of interest to the media.

Written submissions and officer recommendations

Note:

- 1. Submissions are ordered below by the structure of the draft plan and their primary topic, noting many submitters discussed a variety of parks and topics.
- 2. Submissions where amendments to the draft Plan are recommended are ordered first in the table.
- 3. Quoted text from submission is *italicised*. Bold text is proposed changes/ additions.

Submission	Name	Submission summary	Officer comment	Officer recommendations
number			Noted / not accepted	No change to plan
				Accepted – change identified
		NATURAL HERITAG	GE	
NA	GW officers		Suggested changes to: - 18P – to support ongoing stock grazing activities at Battle Hill and allow flexibility in the width of setbacks - 21P – be consistent with National Environmental Standards - to reflect current PNP and NZ heritage listing for the Rail Trail, Pakuratahi Noting that set backs are a minimum and draft Plan policies 5P, 11P and 74P support moving beyond minimum standards in parks.	Change from 40m minimum setbacks to: 18P Stock exclusion zone for riparian margin to change to 15m 21P Plantation forestry a. to change to 10m setback Add f. Remutaka Rail Trail forestry set back minimum 20m
#17	Hutt City Council (HCC)	HCC owns parts of Belmont and East Harbour parks. 'HCC supports the vision and direction of the draft Plan' 'HCC would like to explore opportunities with GWRC to speed up reestablishment of indigenous forests specifically in the eastern side of Belmont Park, and partnering with community groups to improve biodiversity outcomes' Supports 'Reclothing Papatuanuku in a collaborative way with mana whenua and community groups as set out in the draft Plan'. Land use change supported for a number of benefits including increasing recreation opportunities for Kelson residents, improving	Comment: HCC input to master planning and land use change to restoration is important to ensure connections with trails, other restoration work and operational programme co-ordination 'Speeding up' land use change and restoration processes will be determined by Council decisions in the LTP process, grazing licence changes, community and other partner /	Accepted HCC to be added as a stakeholder to additional actions for Belmont, East Harbour and Wainuiomata parks including master planning

Submission number	Name	biodiversity and the quality and mauri of freshwater, supporting Whaitua work and HCC zero carbon target of 2025. HCC would like to provide input to: - Master planning - Speeding up restoration processes - Partnering with community groups - Co-ordinating and collaborating on issues such as pests and weeds Partnering with community groups to establish trails, picnic spots and 'make parks more available to a wider audience to enjoy, and which incentivise residents to participate in wider ecological restoration programmes'	Officer comment Noted / not accepted stakeholder led initiatives. It is expected that a range of passive and active restoration options will be explored through master planning processes.	Officer recommendations No change to plan Accepted – change identified
#62	Porirua City Council	 Supports key directions. Suggests: Plantation forestry also phased out and that PCC be involved in master planning for Belmont and Battle Hill. PCC encourages GWRC to address planning and implementation of riparian management on Regional Parks through the PNP as a matter of urgency. Addition to 21P to phase out plantation forestry. Fast tracking and prioritising riparian planting 49P suggested change. A68 suggest TA's included in collaboration groups Suggests Whitby to Takapu Rd key destination Identifies land transfer option A185. Whitby to Takapu Road added to cross-park trails 	Comment: A6 applies to all parks 'Incorporate Whaitua Implementation Programme (WIP) priorities and actions into park plans and work programmes'. 21P c. says 'Restore areas with native vegetation when current forestry agreements expire'. Riparian planting can be prioritised as part of master planning processes Consistency with District Plans is intended Post Transmission Gully land transfer discussions are ongoing	PCC to be added as a stakeholder to additional actions for Belmont and Battle Hill including master planning. A9. add 'for areas outside of KNEs, to give effect to the restoration priorities identified through master planning. Prioritising riparian planting' A9 Develop and implement habitat restoration plans. A39 add 'and future' needs 49P add g. excluding plantation forestry A68 TA's added in Notes A72 TA's added A123, PCC added, 'a ki uta ki tai, mountains to sea approach'

Submission number	Name	Submission summary	Officer comment Noted / not accepted	Officer recommendations No change to plan Accepted – change identified
				A126, riparian areas added, changed to short - long.
				A165, timeframe changed to short
				A168,169, riparian areas added
				A185 amended to a. Porirua to Hutt Valley, b. Whitby to Takapu Road and map updated
				A172, A185, A197 PCC added in Notes
#23	James Mikoz,	There are serious omissions in the Draft Toitu Te Whenua Parks Network	Comment:	Accepted in part
	Wellington Recreational Marine Fishers Association	Plan 2020-30 as it fails to mention that all freshwater fish travel in and out of the sea throughout their lives. Nowhere in the Plan has there been any acknowledgement that all native freshwater fish travel into and out of the sea throughout their life cycles.	The draft Plan has numerous references to improving fish passage in streams. The extent of their travels is not detailed.	Interpretation panel in QEP to be updated as part of operational activities
		QEP. Nothing has been proposed to capture the sediment before it runs off the dirt tracks around the QE2 Park and flows into one of the streams. Currently along the walking and riding tracks are manmade channels directing the sediment off the tracks directly into a stream? There is nothing to stop logs from entering the Whareroa Stream where with every visit it can be seen the logs have moved up and down the stream with every spring tide, severely damaging the stream bank.	QEP – riparian plantings are ongoing. Significant long term habitat restoration works are proposed. The Plan identifies an action to develop a fire management plan. GW has a take your rubbish home with you policy.	
		Parangarahu Lakes. Fish at present have no free travel into or out of the lakes and money should be spent in providing a free passage instead of this crazy idea to invest money in designing some magical gate. Nowhere in the Draft of this plan is there any mention that this access to the sea is going to be restored.	Parangarahu Lakes-Refer action A271 for fish passage. Also note that this Plan draws on, but does not replicate the Co-management Plan for the Lakes developed in 2014. Refer action 3.1, page 41 which refers to reviewing and	
		GW/ DOC interpretation panel in QEP needs updating. Fire threat and rubbish concerns.	identifying best options for fish passage. The Roopu Tiaki management group determine priority work.	

Submission number	Name	Submission summary	Officer comment Noted / not accepted	Officer recommendations No change to plan Accepted – change identified
			Park boundaries stop at mean high water springs. Greater Wellington works with TA's, DOC and others beyond park boundaries.	
#24	A Rocha Aotearoa New Zealand, Pene Burton Bell	We don't see enough commitment to establishing eco-corridors as GW has previously promised. If anything there is less focus than in the last plan despite public submissions to this. Want more eco-corridors; priority fence-off, retirement and revegetation of most ecologically sensitive areas; continue improving KNEs, especially more effort on eliminating fish barriers and collaboration with neighbours downstream; targets for ecological indicator improvements set and publically reported on; no more exotic trees planted; improve weed and pest control; More tree planting, rewet wetlands and especially peatlands. Stream and river corridors should at least match the Fonterra guidelines to its farmers. More corridor width would be preferred. Support A124 broadening stock exclusion zones	Comment: Re ecological corridors, the Plan focuses on long term large scale restoration in parks, riparian areas provide the interim 'corridor'	
#53	Mark Neeson, Porirua Harbour Trust/Guardians of Pauatahanui Inlet	 Particularly support and endorse proposal to phase out most livestock grazing and note this decision supports climate change objectives. Strongly support restoration to the west of Transmission Gully in Belmont Note that master planning can be time consuming and may not result in shifts which meet community expectations Consultation should be targeted and focused Suggest more generic place plans may be appropriate Support intention to develop a park environment plan at Battle Hill and minimise downstream effects from forestry harvest Suggests further resourcing to support implementation of the plan 	Comment: 64P guides renaming/ naming	Accepted A177 changed to 'unformed legal road' throughout

Submission number	Name	Submission summary	Officer comment Noted / not accepted	Officer recommendations No change to plan Accepted – change identified
#26 and		A177 I endorse the proposal, nevertheless, I request that the term "paper road" be replaced by the more accurate and legally correct term "unformed legal road". Separate to Friends of QEP group but some members in common.	Comment:	Accepted
#88	Bell, Queen Elizabeth Park Restoration Group	See Queen Elizabeth Park as the green southern gateway to Kapiti. When Transmission Gully opens, and if plans to extend the parks network through the Wainuiwhenua extension come to pass, it will have increased status. We are generally pleased with the document and with the strategic direction it embodieswe totally support the retiring of farmland and the rewetting of peatlands [A10, page 42; A83, page 68; A328, page 162] and riparian planting [A239, page 162]. We would like to see these processes advanced as fast as possible. Land-use choices [A340, page 163] and planting of native forests [A78, A79, page 68] are other levers for addressing the climate emergency.' We would like to see a greater emphasis on recycling in Regional Parks. The plan is largely silent on eco-corridors (see however 4P-e on page 38, which refers to 'prioritising threatened forest ecosystems and ecological corridor opportunities within and beyond park boundaries'), which are vital for the flourishing of native fauna, who need to be able to move freely between habitats and food sources. TrailsAt pinch points these corridors could be riparian-style strips a few metres wide either side of the trail (though we would prefer them to be wider). We strongly urge that eco-corridors be included as a priority in the network plan, and followed through into the master plans for the different parks. We are however uneasy that there is no clear explanation as to how the master plans will be arrived at, or what the finished product will look like. Nor have we seen an explanation of how stakeholders and the public will be involvedhow the process will be funded, or how the public will be able to assess delivery against the plan. It is critical that master planning is not a purely internal exercise, otherwise the network plan will have been a waste of everyone's time. In our experience, GW	The draft Plan focuses on overall restoration over a long term. Riparian areas and park boundaries planted with 'green fire breaks' in parks such as QEP and Belmont will be key priorities, with details driven by science and determined through master planning processes. Master planning process are likely to involve extensive iwi partner and community input. The intention is to incorporate them into this statutory management plan as they are developed. This will ensure transparency and accountability through proposed State of the Parks monitoring processes. Recreation suggestions — these are valuable for informing master planning. Greater Wellington is in the process of creating a new website. Fish passage barriers are being assessed across the region.	As per other submissions, ecological mapping added to A8 a. map ecological corridors within and connecting to parks

Submission number	Name	has not always been interested in working collaboratively. Recreation suggestions. One blockage to fish passage that we would like to see fixed promptly is in the section of stream that flows from the Mackays Wetland under Whareroa Road and joins the stream that passes north of the nursery. Don't support planting exotic species or poplars on Poplar Avenue.	Officer comment Noted / not accepted	Officer recommendations No change to plan Accepted – change identified
		Opposed to community garden plantings. Suggest a review of planting events and success/ failure rates. Support some herbicide use, fence removal, nature play. GW website needs improvement.		
#93	Amelia Geary, Forest & Bird	 Agrees with core goals. Strongly support phasing out grazing and suggests better managed and reduced grazing extent at Battle Hill and more shade trees for stock and regenerative farming. Support the prohibition on unaccompanied domestic animals. Suggests more integration of science, and would like to see all wetlands restored as a priority and more focus on pest control Suggests that ecological corridors are mapped for all parks, that the plan doesn't give enough emphasis to pest control, clarification on AEE process for annual grazing licence plans and that farming not permitted under RA, only grazing. Grazing for the purposes of keeping the grass down and maintaining views is quite different to the wholesale spraying of herbicides, fertilizers and killing of woody vegetation to maximise profitability from marginal land. Would like to see removal of public access restrictions to grazed areas, within reason. Kaitoke action needs updating to reflect recent LCAF restoration work QEP would like to see dunes not grazed and restored in addition to wetlands. Oppose spraying of woody weeds and support opening the areas of the park closed to the public for stock grazing Wainuiomata – would like pig and ungulate control 	Comment: Pest control policy and work is addressed through other GW plans and the KNE programme.	F&B added as a stakeholder in A198, A199, A200 Add to A8 a. map ecological corridors within and connecting to parks A280 to change to 'Develop restoration plans working with conservation, recreation and other community groups for the grazed areas encompassing A290 recreation trails'.
#115	Mike McCombie	I applaud the ambitious proposal to reduce the amount of livestock grazing in Belmont Park in particular, alongside the revegetation and	Comment:	Accepted

Submission number	Name	Submission summary	Officer comment Noted / not accepted	Officer recommendations No change to plan Accepted – change identified
		biodiversity conservation goals. I fully support the proposed vision, values and goals that are suggested in the document. Capital Kiwi is nearing achievement of its goal to return kiwi to the Wellington peninsula. The possibility for similarly suitable large-scale habitat like the Belmont hills, to provide homes for such taonga, is sincerely exciting. - Suggests more emphasis on predator control in the plan	A park-wide predator network proposal is commendable and can be actioned via existing plan directions.	More reference to Predator Free groups to be added in stakeholder sections
#56, #126, #207, #259, #266, #277, #374, #380, #381, #104, #118	Shirley Morrison (Onslow Residents Community Association, Jellyspud, Gary, Dom Harris, Richard Davies, Rob Taylor, Kim Beech, Hamish Glen, Ross Murdoch, Merewyn Groom, Graham Bellamy	Biodiversity conservation and restoration support Protect waterways from stock and horses by fencing them and planting riparian vegetation Use every opportunity possible to promote the preservation of natural habitats through the planting of native species especially where land previously farmed is being converted. Maintaining and growing our environment and making it accessible and interesting to the youth is the most important thing. If we can connect the youth to the land and environmental issues surrounding it means they will be the future Kaitaki of the land. increase the budget for parks to increase pest animal trapping, increased pest plant control and native plant/tree restoration. In the balance between recreation and preservation/protection of natural environments and habitats, recreation must come second. Be even more upfront about the network effects - for both biodiversity and recreation the activities of Territorial Authorities, central govt and private landowners will have positive and negative spillovers. Faze out and remove forestry activities as soon as possible to take advantage of areas recently cleared that can be regenerated. We wish to submit in support of the Draft Toitū Te Whenua Parks Network Plan 2020-30. In particular we would like to endorse the retirement of farmland and restoration of native bush. Suggests a range of practical measures to minimise fire threat:	Noted The Plan identifies an action to develop fire management plans	Accepted 2.7.4 Key Native Ecosystems, additional sentence 'Much of the indigenous habitat within parks network is managed under the KNE programme'. Outcome 6.22 amend (i) Biodiversity values are improved '(no net loss of biodiversity, and preferably net gain)', ecosystem resilience and mauri is strengthened.

Submission number	Name	Submission summary	Officer comment Noted / not accepted	Officer recommendations No change to plan Accepted – change identified
		Native forest resits fire. Park management to prevent ignition events Land clearing burns and machinery remains the source of most wildfires, while the number of wildfires from escaped bonfires, rubbish fires and camp fires is increasing. Land clearing burns and rubbish fires should not be occurring within park boundaries (but such fires may occur as a result of the activities of neighbours). This risk can be managed through the use of park management strategies, and the strategic use of fire breaks to limit fire spread and enable access to quickly extinguish fires which do occur. Where physical fire breaks of clear space may be difficult or undesirable, green breaks consisting of plantings of especially fire resistant species may be preferable. Park management strategies and green breaks as described above could be effectively used to protect planted areas which they become established.		
#384	Bev Abbott, Wellington Botanical Society (BOTSOC)	 Suggest:further environmental scanning is requiredconducting a new environmental scan may be beneficial before making further revisions to the draft PNP because of Covid-19 and proposed RMA and NPS changes further definition around master plans and their relationship to the statutory parks plan. It suggests the blue-prints in master plans can trump policies and actions in the main PNP. We recommend you find a more focused title for this collaborative work. We see it as a subsidiary levels. Council will also need to decide if it wants the results of master planning processes to have the same statutory status as the draft plan which has already been through the public consultation processes required under the Reserves Act, and if so, how this could be achieved. We wonder if the development of master plans for specific parks could be addressed through GWRC's draft Long Term Plan? 	Comment: Master plans provide the opportunity for more detailed planning with a focus on land use and spatial elements. The intention is that master plans will be incorporated into the statutory parks plan as amendments as they are developed. However this has not been made explicit in the draft plan. Change suggested to 72P for clarification. Overlap in plan goals is acknowledged The purpose of the Regional Pest Management Plan is to focus on pest animals.	Accepted 72P 'and incorporate into the Parks Network Plan through the amendment processes'. Upper Hutt Forest & Bird added to notes in Kaitoke section

Submission	Name	Submission summary	Officer comment	Officer recommendations
number			Noted / not accepted	No change to plan
	Name	 Plan goals overlap. Don't agree with exotic plantings in parks, and suggest we check the RA for 49P. Would like to see a clear statement recognising the relationship between the control of animal pests and the sequestration of carbon and a sustained focus on pest animal control and that this will facilitate restoration processes. Suggest that no more trails are built to stop vegetation loss and fragmentation but suggest this may result in more unauthorised track building, displacement of some visitor groups. Suggest gravel isn't used on tracks Suggest Appendix 5 outline the approach for montoring and reporting Suggest adding hyperlinks within the plan to KNE plans Ensure experienced facilitators, access to specialists in many disciplines, and indicative financial and carbon budgets are available to support master planning, especially when planning 	Developing monitoring and reporting methodology is an action in the draft plan. The RA allows for exotic plants and gardens in Scenic Reserves and identifies protection of indigenous flora or fauna in Recreation Reserves. 49P allows for taking of specimens. This is addresses in the Rules section of the draft Plan. Parks where grazing activities are undertaken are identified in the plan. Suggested restructuring of sections noted. Many issues fall under multiple	
		restoration and recreation projects. A more coherent PNP could be achieved by moving all the grazing related text from sections 2.3 ('conservation opportunities') and 6.2 ('natural heritage').to section 2.5 (Climate change and sustainability). Create a new appendix with definitions and descriptions about different types of restoration to contribute to sound decision-making and planning for restoration on large areas of formerly grazed land. Include a table naming parks where grazing is to cease, the hectares to be restored, the main ecosystem types, where the plants will come from, the proposed method of restoration, the estimated 5-year cost, and any end dates that have already been agreed	-	
NA	GW officers	Proposed new section 2.2.7 Trail related activities	Comment:	Additional text as proposed
		Walking / tramping, dog walking		

Submission	Name	Submission summary	Officer comment	Officer recommendations
number			Noted / not accepted	No change to plan
				Accepted – change identified
		Greater Wellington's park network has over 230 kilometres of tracks for walking and 230 kilometres of roads; in total approximately 460 kilometres of road and trail available for recreation activities. Many parks have areas where walking activities are the focus such as much of the Northern Forest in East Harbour, Wainuiomata park and the native bush area of Battle Hill. Greater Wellington's research consistently identifies walking (encompassing dog walking) as the most popular recreation activity in parks (followed by cycling/ mountain biking, jogging/ running and tramping). Feedback to develop the Plan identified a number of opportunities to better support walking / tramping activities including improved signage, information about opportunities, more access and accessible facilities and in some parks, development of new track connections to create easier walks. Key actions in	This suggested new text is to reflect the importance many submitters place on trail-related activities and hunting.	Accepted – change identified
		the Plan relate to improving accessibly, signage, more story telling of interesting features and development of 'key destinations' to support walking / tramping experiences. Dog walking areas are not defined in the Plan or on and off-leash areas which are managed on a park by park basis. Cycling/ Mountain biking		
		The park network offers a variety of cycling and mountain biking opportunities including dedicated mountain bike trails in Belmont and Pakuratahi parks. Across parks there are over 350 kilometres of track and road available for cycling activities.		
		E-bikes have transformed and supported the significant growth in cycling. They help reduce barriers to participation such as steep, hilly trails. Cross-park routes such as 'Te Ara O Whareroa' through Queen Elizabeth Park sustainably connect communities and are hugely popular. A proposed cycling route through Belmont park from the Waihora Crescent park entry in Waitangirua to Hill Road, Belmont will connect Porirua with the Hutt Valley and support recreation and commuter cycling. The Remutaka Cycle Trail, encompassing the rail trail in Pakuratahi, is part of the NZ Great Rides network and will be further enhanced. The proposed 'Akatarawa Traverse' from the Queen Elizabeth Park Kāpiti coast through Akatarawa forest to the Hutt Valley will be a draw card for the region		

Submission number	Name	Submission summary	Officer comment Noted / not accepted	Officer recommendations No change to plan Accepted – change identified
		There are a range of actions in the Plan to support mountain bike network enhancements including a number of new trails and facility improvements such as updating access barriers to make access easier. Appendix One outlines principles for trail development and a 'Track assessment criteria' for consideration of changes including environmental impact assessment process.		
		Horse riding		
		Horse trail riding in parks is a long standing tradition along with pony club and competitive eventing activities. There are pony clubs in QEP, Battle Hill, Belmont and Kaitoke parks and trail riding opportunities in Akatarawa, Pakuratahi and Baring Head parks. A number of clubs are based within parks. Horse riders can enjoy a variety of short and long rides through a variety of landscapes with over 160 kilometres of horse riding trails available.		
		Multi-day trail riding is increasingly popular. Long rides are possible through Akatarawa, Belmont and Pakuratahi parks. Facilities for horse riding vary across parks. Actions in this Plan include improving float parking areas, providing more mounting blocks and supporting overnight stays.		
		Hunting		
		Reducing the impacts of introduced pest animals (also referred to as game animals) such as goats, pigs, and deer on the environment through hunting for recreation purposes can be beneficial in some parks. Deer, tahr, chamois and wild pigs, are legally Wild Animals under the Wild Animal Control Act or Game Animals under the Game Animal Council Act. Collectively with other species such as trout, salmon, ducks, pheasants, quail are considered by hunters to be species of recreation hunting value.		
		Hunting organisations identify that the activity can be a gateway to encourage people to contribute to protection of the habitat through other activities such as predator trapping. Recreational hunting		

Submission number	Name	Submission summary provides an important connection to nature, known as biophilia,	Officer comment Noted / not accepted	Officer recommendations No change to plan Accepted – change identified
		encouraging people to engage with the outdoors and learn backcountry skills. In regional parks the pest/ game species harvested for recreation and food and can provide benefits for broader pest animal control objectives. Hunting activities are managed via permit systems. Public safety is the overarching priority. Safety considerations include public perceptions of safety, proximity to population, recreation trails and activities. Hunting activity areas and periods are defined via the permit system and revised periodically as circumstances change.		
		Public access		
#195, #196, #198, #199, #270, #291, #335	Caaaaam, GeoffW, SarafiNZ, Woodsie, Wendy Barry, Ellen Blake	Accessible facilities/ barriers to access The accessibility barriers that are installed in some places are hard to use on bikes. The narrow one is too narrow for a kid seat on a bike. We use the high arch one. Firstly feed the handle bars through one at a time and then you have to tip the bike up to get the kid seat low enough to get through. Do-able but it definitely shouldn't be so hard to get through. Make the accessibility barriers easier to use. Ensuring everyone has access means removing or changing the barriers at access points. I am unable to get my bike through most barriers with my child seat on the back without a second person to help lift. Loving the new Bike gates, way less chance of injuring myself trying to get the eBike over the stiles etc. Also now able to take an older friend out by hiring an eBike Regarding making parks more accessible, I often have issues entering parks on my bike with my daughter in her bike seat on the back of my bike. The gates/barriers don't accommodate us both to fit through so I need to get her off my bike, lift my bike over the gate, lift my daughter over the gate then strap her back in her bike seat.	Comment: Access to and within parks and entry barriers was a key topic of discussion at public drop in sessions during consultation. Objective 6 (mislabelled as 5) on page 49 identifies 'Apply principles of universal design to park facilities and ensure a wide range of accessible recreation opportunities are provided'. A42 is 'Undertake an access audit to identify key issues'	Accepted Add to Notes: Equestrians, cyclists, other park user groups.

Submission number	Name	Please consider access for people in wheelchairs. There aren't many options for nature lovers to get into the wilderness yet it's so critical to their wellbeing.	Officer comment Noted / not accepted	Officer recommendations No change to plan Accepted – change identified
		Walking / Mountain bi	king	
#50	Lyon Edwardson, New Zealand Walking Access Commission Ara Hīkoi Aotearoa	We endorse the Parks Network plan. We lend our support to the following priorities within it: - Key destination regional trails - Developing a diverse network of shared trails - connected regional trail network Urges GW to: - support access to parks for people without cars - improve the provision of wheelchair- and pram-friendly trails, including associated facilities (such as accessible parking and toilets), as this group of users often misses out on outdoor access opportunities Recommendations - The Commission recommends the Regional Council continues to protect significant key destination trails by creating enduring access easements. We recommend the Commission to provide support to the Greater Wellington Regional Council to work through the legal and survey requirements to protect key regional assets. - The Commission also recommends the Regional Council focus on equity of access, ensuring that all Wellingtonians can access its parks through public and active transport modes, in addition to private motor vehicles, and that people with wheelchairs and/or prams can access local trails in nature with appropriate associated infrastructure.	Comment: The draft Plan has sought to address issues of inequity of access highlighted by the public and stakeholders in the initial consultation to develop the plan. This includes access for communities near western Belmont Park and Northern QEP. Developing at least one highly accessible trails in each park is a key action.	Accepted A40 add bullet point actions: - Ensure entry barriers easily enable core users to access parks - Consult with different user groups in planning and design processes - Utilise event opportunities for vehicle access, promoting to people with limited mobility Notes column: Horse riders, MTB, walkers/trampers, accessibility groups and others'
#75	Ian Goodwin (Forest & Bird Wellington	Support's key directions, park name changes. Disappointed that walking and tramping groups not identified in implementing various actions or master planning or in general. Suggest insufficient information about incompatibility of different activities.	Comment: Shared / multi-use trails are a priority over single uses to make best use of	Accepted More references to be added to walking and tramping clubs

Submission	Name	Submission summary	Officer comment	Officer recommendations
number		•	Noted / not accepted	No change to plan
				Accepted – change identified
	Region	Suggest more detailed permissions table.	resources and minimise a proliferation	throughout including overarching
	Tramping Club)	Section 2.2.2 doesn't identify why master planning in some parks and	of trails.	stakeholder tables for all parks.
		not others.	A76 b. monitoring implementation	New section 2.2.7 proposed above
		A76 should include consultation with park users/ stakeholders <i>Policies</i>	against goals encompassed	
		should be expanded to include provision (to the extent possible) and promotion of public transport to parks. A92 and A94 should be expanded to reflect this.	stakeholders within the Way We Work goal and references in stakeholders in c. but does not outline details.	A76 add f. 'encompass mana whenua partner, park stakeholder and public feedback'
		A84: covenanting of native forest areas should be 'in perpetuity'. List of minor suggestions	A92 this encompasses promotion of public transport	A84 changed to 'in perpetuity'
			The level of detail suggested cannot be spelled out. There is overarching commentary in each section to identify that place specific rules apply such as track uses.	
#120, #136,	Shane Wetzel,	A Lot of the parks could cater better by having longer multi use trails is	Comment:	Accepted
#209, #240,	Grahcoe, Paule	in MTB and walking/tramping.	Other long distance trails can be	Akatarawa Traverse to be added to
#246, #267, #349	Oliver, Steve Meeres, Alan Smith, Felix ,	The plan needs to show opportunities to link up existing parks with walkways, cycleways etc ie in particular, linking QE Park to Battle Hill via the farmland coming surplus as a result of NZTA building the Gully	explored considering trail assessment processes identified in the draft Plan.	Map 4 as a general arrow into Battle Hill
	Marwick , Blake Sutton	Road.		More reference to walking/ tramping groups added throughout
	Sutton	There needs to be consultation with Walking/Tramping Groups representatives when planning future tracks in all parks.		groups added tilloughout
		I particularly support the idea of linking the parks via user friendly MTB / walking trails, for example, Queen Elizabeth Park, Whareroa Farm, Battle Hill, Akatarawa Forest and The Hutt Valley.		
		GW does not have good track record for pragmatic, real and sustained coo-operation with adjacent councils, always seeming to put its		

Submission number	Name	Submission summary	Officer comment Noted / not accepted	Officer recommendations No change to plan Accepted – change identified
		emphasis on "boundary lines on maps" rather than on the practical on-the-ground realities for those actually using those regional parks. Put some priority on completing the two big regional cycle trail opportunities (i) Akatarawa Traverse linking QEP and Akatarawa RP and (ii) the cycle trail around the coast from Orongorongo River to Eastbourne. In both cases the trails are "pretty much already there" and with some GW effort and positive liaison with adjacent landholders		
		including HCC et al they could be moved from 90% done to 100% done, and marketed to GW's benefit, attracting users and drawing attention to the excellence and worth of the GW Regional parks. More Mountain Bike and walking trails.		
#37	Jeremy Eckley (Upper Hutt Walking and Tramping Club)	Congratulates GW in preparing the Draft Parks Network Plan, and for the thorough and detailed approach. Support: - Consistent park naming, land use change to restoration, master planning but suggests these should be for all parks that don't have them - Suggests walking and tramping groups be included as key stakeholders - Overall it is felt that insufficient attention is paid to walking/tramping as a specific recreational activity and walking trails protected from use changes - Suggest more detailed levels of permission for activities - Suggest that monitor progress on achieving Parks Network Plan goals should include a provision for consultation and feedback from Park users/stakeholder groups. - Do not support trout removal A374 in Wainuiomata - Various suggested changes in the Rules	Comment: The draft Plan generally refers to 'community' groups and introduces a wider AEE process Proposed State of the Park monitoring for plan implementation methodology is yet to be developed but can include Park users/stakeholder groups. The introductory section to the Rules identifies that there are some restrictions in some places and activities. Level of detail suggested is not included in the Plan.	Additional reference to walking/ tramping to be added. Refer new proposed section 2.2.7 above. A185, walkers added Rules table correction for 'Motorised Recreation, Category B' accepted
#46	Cathy Wylie (Tararua Tramping Club)	Generally supportive of the work evident in this draft Toitū Te Whenua Parks Network Plan 2020-30concerned that walkers and trampers have sometimes been overlooked in the preparation of this plan, and the tramping and walking groups which can offer their experience and	Comment: The plan refers to 'community groups' with the intention of including a range	Accepted in part More references added to walking / tramping clubs added throughout in Notes and to master planning actions

Submission number	Name	Submission summary understanding are not clearly identified as key stakeholders. Our particular interest is ensuring that	Officer comment Noted / not accepted of groups including walking/ tramping clubs.	Officer recommendations No change to plan Accepted – change identified
		 a. track development does not occur at the cost of existing tall forest d. existing tall forest is protected with ongoing trapping and pest control e. each park has a Master Plan, in which tramping and walking groups are involved as stakeholders. 3. We would welcome the opportunity to contribute to the Master Plans for each of the parks, or to discuss these points further. 	AEE process encompasses new track developments Pest management encompassed in KNE and volunteer programme work	
#78	Danilo Hegg (Federated Mountain Clubs)	 Supports: reduced grazing and increased reforestation of the Park to meet carbon neutrality goals Strongly supports the action that encourages further land acquisition, protections and recreation links in the Cameron Creek, Gollans Stream and Wainuiomata River catchments. (A261) the rules around stock grazing (pg 195) Suggests: an action to negotiate and provide enduring public access to the Park from Riverstone Terraces along Bulls Run Road Cannon Point and Birchville Dam is recognised as a distinct entity from the wider Akatarawa Forest, and managed in close collaboration with Upper Hutt City Council backcountry camping in Belmont Regional Park become an allowed activity. change to the point (e) of the list on page 183, to "It involves a lease, licence, easement or land exchange". Does not support: the concept of the Akatarawa Traverse, development of glamping and concessionaire facilities in Kaitoke (A281). Wants to be added as a key stakeholder for Belmont, East Harbour 	Comment: Access to Akatarawa park is restricted for safety reasons during forestry operational hours. It is open to the public after hours and weekends. Not all leases, licences, land exchanges require public notification, some are minor activities or utilities.	Accepted in part FMC to be added a stakeholder for Belmont and East Harbour Rules section, page 184 'Backcountry camping' to be changed to 'Allowed' for Belmont and 'Managed' for QEP and Baring Head.
#79	Owen Cox (Parawai Tramping Club)	Queen Elizabeth Park. Agree with the proposals. We are especially pleased to see comment about enabling public access to currently off-limits parts of the Park.	Comment:	Accepted KCDC added to A114

Submission number	Name	Submission summary	Officer comment Noted / not accepted	Officer recommendations No change to plan
		We were puzzled as to why the cycle track south from Eastbourne around the coast past Pencarrow and over Bering Head to the Wainuiomata Coast Road is not marked on the maps. Kaitoke – track suggested for map Akatarawa – does not mention walking/ tramping, misses KCDC in A114. Perkins Land suggestions.	The legal Pencarrow coast road enters the sea. The current road crosses private land, not public park. The Kaitoke track suggestion is in the adjoining water collection area and outside the park and the scope of this management plan. Walking/ tramping groups added as per other submission notes.	Accepted – change identified
			Perkins land future uses post TG completion are ongoing. Refer Wainui Whenua related submission (acquisitions).	
#80	Gillian Candler & Philippa Doig	We agree with a renewed focus on conservation, recreation, community and climate change. Walkers and trampers are key stakeholders and should be acknowledged in the plan and consulted. We think more work needs to be done on mitigating conflicts between conservation and recreation by wheeled or motorised vehicles. Not all parks need to be highly accessible, some parks offer wilderness experiences, which are spoilt by asphalt, gravel or graded paths. Accessibility is a great principle, but more visitors means more car parking unless public transport options are available. We also question the need for placing more phone towers etc in the forest	Comment: Phone towers are an operational matter	Accepted A131 more reference to be added to walkers / trampers as key stakeholders
#105	Chris Horne	Supports conservation opportunities, climate change actions, It is imperative that GWRC does all it can to restore the "carbon-sink" values of all the plant communities on the lands it manages on the public's behalf. Thus GWRC must strive, using all methods at its disposal, to eliminate all alien animal species. Suggests tracks not trails and prosecuting unauthorised track builders. Asks what master plans are? Suggests no deer repellent on 1080 or	Comment: Appendix 1 describes master planning	Accepted in part Busses added to maps at Major Drive, Kelson

Submission number	Name	Submission summary more mountain bike or trail bike routes in the Akatarawa park. Doesn't	Officer comment Noted / not accepted	Officer recommendations No change to plan Accepted – change identified
		agree with planting exotics for amenity purposes at Battle Hill. Suggests more pest animal control in Belmont, Kaitoke and East Harbour. Add bus to Belmont maps at Major Drive. QEP GWRC should advocate to Kiwi Rail for the construction of a platform at Mackay's Crossing for trains to use at weekends and for special occasions at the park. I consider that the among "Restricted activities" should be the construction of more tracks and "trails.		
		Horse riding		
#12 & #176, #160, #162, #163, #164, #165, #166, #167, #171, #172, #173, #174, #175, #177, #180 #181, #182, #186, #189, #191, #192, #260	Kate Armstrong, Ruth, Kelly, Josien, Richard Schimpf, Ceciel, Rcahel Rolfs, CVW, Penelope Haines, Willowsrun, Wilkinson, Lesley Blackmore, Emmajo, Gina, Awells, Julie33, AbbyJ, CGMcC, Khegglun, Sharon Baker, Shelly Warrick, Jacqui, Debbie Dorne, Carolin Beaufort, Chris	Multiple objections to a proposed horse riding pass as per A20, page 46 'Investigate the development of a casual horse riding permit system such as 'parks horse riding pass' to help improve cross-country trail riding experiences for horse riders e.g. Auckland Council's free of charge 12 month pass which enables riders to have streamlined access and receive information updates on temporary closures or biosecurity issues.	Comment: In the initial consultation to develop the plan many equestrians asked that Greater Wellington streamline and improve access arrangements. The word 'permit' was interpreted by many to mean more control. The intention was actually to make it easier for horse riders as per their request.	Accepted Suggested revision of this action to 'Investigate a streamlined access system for horse riders across the park network in liaison with equestrians and TAs" Proposed new action, Recreation Experience page 50 New action after A20 'Across parks improve facilities for horse riders including mounting blocks, hitching rails, float parking areas, and investigate further bridle trails, in particular long distance trails. Notes: equestrians groups, TA's Belmont section of plan: Add equestrians in notes column to additional actions.

Submission number	Name Manning, Jenni Walsh	Submission summary	Officer comment Noted / not accepted	Officer recommendations No change to plan Accepted – change identified
#57	Ruth Halliday (Kapiti Equestrian Advocacy Group)	Replace the term shared path with multiuse path where appropriate. Multi use includes walking, cycling and horse riding. Shared path excludes horses Include horse riding as a permitted activity in all Parks Include equestrian groups in discussions when developing new/existing trails Where camping areas are to be established include paddocks and/or pens for horses so horse riders are also able to undertake this activity Minimise entry obstacles to parks for horse riders. Currently riders need, keys, fobs or phone numbers to gain entry to different parks. This is cumbersome and difficult to understand. Establish a working group, including riders, to develop one consistent system without the need for any permit system Develop parking areas at all trail heads with signage, hitching rails, mounting blocks, wash down areas and manure bins Develop access and parking points in Belmont Park (as above) with long term planning for access from Pauatahanui Improve trails for horse riders between Parks eg Q E Park to Battle Hill and Battle Hill to Belmont Work with Local Governments to provide consistent signage and messaging throughout the Region Work with Local Governments and Equestrian Groups to develop opportunities for Equestrian Tourism in the Region	Comment: A131b, Battle Hill camping includes action for equestrian camping facilities.	Accepted in part Proposed additional actions relating to horse riding as above Rules section change recommended Page 190 Rules. Add QEP to 'Managed' camping as item 'i' Fully self-contained limited sites QEP' Action A327 amended to investigate camping options though master planning in QEP, refer QEP section below Add Kāpiti Equestrian Advocacy Group to the list of park stakeholders
#193. #204, #214, #220, #228 #260	Taylor, Janetf, Rachel Fletcher, Glen McCauley, Cora, Jenni Walsh, Rachel	Horse riding and float parking areas. I would love to see more permitted horse riding areas where dogs are also allowed. The plan misses an important customer base an community. The community of Horse riders that has traditionally used the parks for recreation. There is a lot of emphasis on enabling Mountain Biking and	Comment: Draft Plan policies and rules support prioritised public access to and within parks.	Accepted in part Proposed additional actions relating to horse riding as above

Submission	Name	Submission summary	Officer comment	Officer recommendations
number			Noted / not accepted	No change to plan
				Accepted – change identified
#268, #271,	Jones, Rachel,	Walking, but these efforts seem to be at the disadvantage of		
#293, #319	Hayley Auld ,	recreational riders. This community needs to be catered for through the		
	Sally Mitchell	provision of safe, well-formed paths suitable for multiple riders. There		
		is contention on the shared paths, and this practice is a danger to both		
		groups, and leading to tensions between riders and bikers.		
		' horse riding in Belmont is primarily a young female activity. A		
		demographic that should be encouraged and supported in their out		
		door sport activities. Sadly in contrast with the mountain bikers,		
		advocacy for the horse riders seems to be hard. I have been on the		
		sidelines of several discussions re horse activities in the region and it		
		always seems to be a battle to ensure they are heard (the other was on		
		the Kapiti Coast and the establishment of their track systems).		
		Consider the opportunity, both socially and from a tourism perspective		
		if there was a bridleway from Belmont connecting through Transmission		
		Gully and Battle Hill to the Coastal bridleways enabling multi-day treks		
		with camping and overnight opportunities on the way. This accessible		
		from 10 minutes from the city!		
		I would like to stress the need for GWRC to always consider horse access		
		within all Regional Parks and not install 'human' cattle stops or barriers		
		that deny access for horse riders. Small timber gates with long-handled		
		access, spring loaded to ensure they remain shut are suitable for all park		
		users.		
		I'm a recreational horse rider and am increasingly disappointed with the		
		emphasis on mountain biking with all of these parks to the detriment of		
		horse riding. I would ask that any further development of mountain		
		biking tracks be equal to the expansion of horse riding tracks available		
		in all three of these parks.		
Hunting				

#87	Name Tim Gale (NZ Game Animal Council)	Game Animals (deer, tahr, chamois and pigs) are now recognised as valued introduced species in Te Mana o Te Taiao - Aotearoa New Zealand Biodiversity Strategy 2020. The GAC recommends reference to game animals in the Park Network Plan to compliment the sentiment outlined in Te Mana o Te Taiao - Aotearoa New Zealand Biodiversity Strategy 2020. The GAC recommends the contribution hunting makes to the integrity of the ecosystem and gains to societal health and wellbeing is considered and detailed in the drafting of the Plan. The GAC recommends working in partnerships with hunting organisations in the Wellington region to provide coordinated and targeted game animal management in areas of concern to GWRC. Local hunting organisations are in a position to act as facilitators to mobilise their members to undertake hunting where and required. Throughout the document there is limited reference to hunting. The GAC strongly recommends an increased mention of hunting in sections talking about recreational activities within the park and region. Page 215. Re-categorise hunting in table to 'High impact and High benefit'. Recreational hunting aligns with all the stated goals of the PNP. Suggests more overnight access in Kaitoke and Wainuiomata, ballot extensions in East Harbour and hunting area extension in Pakuratahi.	Officer comment Noted / not accepted Comment: The hunting areas in Kaitoke and Wainuiomata are outside the regional parks and in the water collections areas which are managed under a separate management plan. No ballot extensions are proposed for East Harbour at this stage. This is determined operationally. Hunting areas are not proposed to change in Pakuratahi. The areas defined for hunting are for public safety purposes.	Officer recommendations No change to plan Accepted – change identified Accepted in part More general reference to the value of hunting and working in partnership added. East Harbour rule change proposed as below Table 215 hunting and bees swapped
#59, #123, #224, #227, #247, #272, #280, #283, #284, #285, #286	Simon Morley, Jmb, Brock Beyer, Anthony Coomer, Olivia Nottingham, Rob Howey, Les Ryan, Peter	I have the following feedback in regards to GWRC current approach to managing game animals and engaging with the hunting community. It would be nice if some of this could be taken on board, which would foster better local engagement from hunters in our regional parks, which would have social, economic and conservation benefits if undertaken in a managed way.	Comment: Multiple submissions about hunting	Accepted in part Rules, page 196 'To be phased out by 2025' deleted Refer above proposed new section 2.2.7 encompassing hunting.

Submission number	Name	Submission summary	Officer comment Noted / not accepted	Officer recommendations No change to plan Accepted – change identified
#289, #290, #292, #299, #300, #304, #306, #307, #308, #312, #314, #315, #318, #321, #337, #351, #369	Henderson, Justin McCabe , Phillip Meyer , Pierre Pradervand, Matthew Deiderich , Chris Green, Stefan Botha Wally Potts, Tim Watson, name redacted x2, Nigel Jeffries, Andy Roland, Simon Larsen, Peter Blang, Kovacs, Bryce Shepherd, Ed Trotter, Graeme Blanchard, Theren Williams, Blair Scotland	4. Increased engagement of GWRC pest animal teams with hunting community groups in areas where they restrict access or don't allow hunting 5. Overall a better consideration of and allowance of hunting in the region, which would promote individuals to hunt locally rather than leaving the region. This would also promote connection with local whenua and likely lead to further community programmes such as pest control and hut maintenance by hunting groups. Deer Hunting in the northern forest area of East Harbour region park should in no way be faded out by 2025. This is public land and we have a right to go hunting in there. It really doesn't harm anybody and the hunters pay money to enter the ballot. We have friends from GWRC pest control who tell us of deer around various Hutt Valley suburbs but are not huntable, so are culled at rate payer expense. Why can't we promote archery in greenbelt areas closer to population which would allow hunting bit massively minimise risk to public.		
#282, #294, #297, #345 #76, #82	NZ Deer Stalkers, Wellington Branch, Anton Marsden, NZ Deer Stalkers Association, Ricky Kernohan, Gordon George	Wellington Branch of the New Zealand Deerstalkers Association (WB-NZDA) has not been identified as a stakeholder for any of the regional parks in the Parks Network Plan (PNP). Our members are frequent visitors and recreational users of the regional parks. Please amend PNP to identify WB-NZDA as important stakeholders of the parks; in particular, Akatarawa Forest, Belmont Regional Park, East Harbour Regional Park, Kaitoke Regional Park, Pakuratahi Forest and Wainuiomata Recreational Area.	Comment: Hunting is permitted as a Managed activity in Wainuiomata Recreation Area. The Wainuiomata/ Orongorongo Water Collection Area is managed under its own management plan and outside the scope of this Plan.	Accepted in part As above NZDA Wellington Branch to be added as a stakeholder

Submission number	Name	Submission summary	Officer comment Noted / not accepted	Officer recommendations No change to plan
			Noted / not decepted	Accepted – change identified
	(NZDA Hutt Valley Branch), David Shaw	The Wellington Branch of the New Zealand Deerstalkers Association should be recognised in the PNP as key partners when it comes to the management of the ungulate (deer, pig and goat) resource across the parks network:		
		Page 196. The following sentence "Hunting for recreation purposes does not take priority over Greater Wellington's other pest animal management" needs to be amended to recognise the WB-NZDA as key partners.		
		Recreational hunting and / or protein gathering has not been identified once in the PNP as an important recreational and cultural value in the PNP, despite it being a very popular recreational activity and aligning with the stated PNP goals. The PNP goes to great lengths to encourage activities such as mountain biking and hiking, but does not encourage recreational hunting despite aligning with all the core values for the parks, Why? Please amend throughout.		
		Specifically, Page 215 - Recreational Hunting in the table on page 215 needs be re-categorised to 'High impact and High benefit'. Recreational hunting aligns with all the stated goals of the PNP.		
		Access and removal of barriers is a core goal of the PNP, however access to recreational hunters is being restricted, and in the case of Wainuiomata and East Harbour completely lost. The WB-NZDA strongly oppose this, it is 100% inconsistent with PNP state goals. Access for recreational hunters should be improved in the following ways: Overnight access should be granted to WB-NZDA members and the wider hunting community across all parks including the water reserve catchments Wainuiomata and Kaitoke.		
		We strongly oppose recreational hunting being prohibited in East Harbour and Wainuiomata by 2025, please amend accordingly.		
		The New Zealand Deerstalkers Association Incorporated speaks and advocates on behalf of New Zealand's recreational hunters and note the absense of partnership and consultation with the clubs located in the		

Submission number	Name	greater Wellington area. Please update the plan to include NZDA and our local branches as key stakeholders in the hunting aspects of the plan. Deer and hunting have cultural, recreational, and food gathering values that are overlooked in importance. This needs to be rectified in the plan.	Officer comment Noted / not accepted	Officer recommendations No change to plan Accepted – change identified
#114	Heather Phillips and Donald Love	Concerns about pest animal management including pigs, deer and goats. Identify that the draft plan does not mention wild cattle and how they are managed and the risk the pose to adjoining/neighbour landowners – safety wise and/or TB infection potential. 3. No level of pest animal population densities (cattle/pig/deer/goats) that will trigger control measures needed to reduce damage being done to environment and neighbours' properties (both farms and private native bush areas). 4. The methodologies that are to be used to reduce/eradicate pest animals (cattle/deer/pigs/goats) is absent from this plan and the referred to GWRC Regional Pest Management Plan 2019-2039. 5. Hunters liberating/releasing pest animals is stated as an offence in the Parks Plan, but there is no direction/plan of action that GWRC will undertake when these offences occur – (can say it is an offence but need action/prosecutions/jail/large fines to follow and this needs to be clear within the plan). 6. Fire management/mitigation states that to return the vegetation of parks to their natural states (ie 'green vegetation' firebreaks) being a form of "fire response plans". How does this mitigate the fire threat? These forests burnt extensively (from Paraparaumu to Hutt Valley via Moonshine and Horokiwi Valleys), when still virgin forests in 1898.	Comment: The Regional Pest Management Plan 2019-2039 provides guidance on these matters of concern	Accepted in part A98 add 'Work towards managing threats to indigenous ecosystem health by supporting the KNE programme and associated pest plant and animals programme work' Page 76 additional text under Natural Heritage Under the Key Native Ecosystem programme much of the park is classed as a KNE.
#298, #301, #335 #48		Anti-hunting	Comment: Predator control programme is part of KNE programme work recognising that	Accepted, but no change to draft Plan Public perceptions of safety is one of the key considerations in determining

Submission number	Name	Recreation hunting shouldn't be happening in the parks anymore if you want to encourage more walkers and riders. There should be enough DOC land available for alternate use of venue. Ban hunting and gun carrying except for registered pest people We request that the phasing out of recreational deer & pig hunting be phased out by 2025. Specifically I would like to see an additional action to complement A166-A169 Support initiatives to develop a Park-wide predator control network, involving the community and mana whenua, to improve the safety of kiwi and other rare native birds returning to the Park.	Officer comment Noted / not accepted in some parks this does not include the whole park. Community lead predator trapping has a significant role in these areas. Action to phase out hunting in Northern Forest by 2025 to be removed as per other submissions.	Officer recommendations No change to plan Accepted – change identified where hunting activities are permitted and the duration of ballots. Refer additional text re hunting for recreation purpose above. A222 allows for review of seasonal hunting activities in consultation with community.
		Camping/ overnight st	:ays	
#20	Kaumatua Tramping Club	On behalf of our Club I would like to strongly commend your team for the detailed and careful work that has been put into this document. It is a superbly crafted work, rich in information and inspiring in its approach. We are especially delighted with your proposals to develop links and connectivity between currently disconnected parks, and between them and conservation lands. We also believe that there are opportunities to involve supportive private landowners in helping to connect parcels of park and conservation land, for example to develop a mountain-to-sea experience in East Harbour Park and Baring Head. Our hope would be that GWRC, perhaps in collaboration with the Walking Access Commission, could take a lead in developing these opportunities.	Comment: There are a number of submissions for additional walking/ riding camping or hut stays. Refer submissions for camping/ overnight stays	Accepted Camping rules updated to allow backcountry camping in Belmont and QEP and investigate sites in Akatarawa. Refer above and proposed new action below.
#364	Eastbourne Scout Group (ESG)	The ESG would like to open discussions with the Wellington Regional Council (WRC) in regards to the future of this Hut and its potential use by the Scouting youth of Wellington for years to come. While ESG would take the primary role of responsibility for the Hut, we would like to encourage other local Scouting Groups to use it to enable	Comment: This could be investigated.	Accepted New action after A222, 'Investigate future uses of the backcountry hut for recreation/conservation purposes.

Submission number	James Imlach (NZ Motor Caravan Association Inc.)	more youth to experience the beauty of our Regional Park in a way that is not otherwise so easily obtained. ESG is keen to understand and incorporate any learnings that WRC has from other similar situations with Scouting Groups and what has worked with the Huts they have access to. We want this to be a situation which benefits our Youth (Cubs 8 to 10 years old and Scouts 10 to 14 year old) by providing them an opportunity to experience the NZ wilderness without the risks associated with back-country outings. We would welcome an opportunity to meet and discuss this with a representative of the WRC. The NZMCA's membership is growing at a rapid rate. We urge the Council to be mindful of how camping is evolving and growing in popularity throughout NZ, particularly due to Covid-19, and ensure the 10-year plan accommodates the next generation of kiwi campers. We support the plan where it provides opportunities for all campers and we encourage the council to work with camping groups, including the NZMCA, to ensure the regional parks continue to provide the type	Officer comment Noted / not accepted Note, Kāpiti Scout Groups have also asked to be allowed to camp in QEP periodically.	Officer recommendations No change to plan Accepted – change identified Notes – Eastbourne Scout Group, other community groups. QEP backcountry camping changed in Rules to 'Managed' Accepted Additional investigation of camping through master planning added, refer QEP section.
		camping experiences New Zealanders seek. Fishing		
#49	Corinne Deans (Wellington Fish and Game Council)	Supports easy public access to parks Concerned about proposal to remove trout from Wainuiomata Reserve without consultation A374. Requests removal of this action Suggest that: - the public are excluded from the 'upper part of the reserve' - trout and native fish interactions not likely to be detrimental, that the upstream fishery is an important population source for the downstream fishery - Hunting- duck shooting is changed to 'game birds' on page 186 - Duck shooting be permitted in QEP	Comment: Action 374 to remain as an investigation. F&G NZ are already identified as a stakeholder. The adjoining Wainuiomata / Orongorongo Water Collection Area is closed to general public access but the Wainuiomata Recreation Area is fully open to the public except ranger	Accepted in part F&G NZ to be added as stakeholder in relevant sections of the Plan Typo noted page 215

Submission Namber	ame	Submission summary - That duck shooting is identified a historic and traditional activity at Parangarahu Lakes and that dogs and boating be permitted	Officer comment Noted / not accepted residential area and Wellington Water operational buildings. 'Hunting —duck shooting' is more	Officer recommendations No change to plan Accepted – change identified
		CULTURAL HERITAGE FEATURES	descriptive and change is not required. No change for QEP or Parangarahu Lakes	
Zea Pou	eritage New aland ouhere Taonga NZPT)	 'The Draft Plan demonstrates a comprehensive approach to management of the region's parks' HNZ commend and support: Consideration of historic and cultural heritage values, interpretation, AEE process, accidental discovery protocol, work with mana whenua and community groups, development of heritage management plans. 'The policy direction to phase out grazing on most of the park land is commendable'. HNZ would like to be in discussions about restoration works, in particular at Baring Head where there is 'a high concentration of cultural and historic resources'. Specific suggestions: Some activities e.g. access improvements and car parking at Baring Head likely require an archaeological authority under the HNZPT Act. Interested in all and any heritage places and items, not just those on the HNZPT List. Would appreciate opportunity to be involved in any identified heritage items or destinations, particularly when intention is to enhance and asset or develop interpretation and storytelling Would like to be involved in drafting and development of conservation management plans for any heritage place or item. 	key stakeholders, particularly in parks with significant heritage values. Want to be consulted for any development, enhancement or modification of heritage items or areas.	Accepted 52P c. add HNZPT A319 change to 'Liaise with HNZPT, DOC and others on rail trail enhancements and changes' HNZPT to be added as stakeholder to overarching action for key destinations A45 A319 to be change to

Submission number	Name	Submission summary	Officer comment Noted / not accepted	Officer recommendations No change to plan Accepted – change identified
#34	Dennis Page, Hutt Valley Tramping Club	 Support restoration works and endorse phasing out stock grazing Concerned about fire threat and weed management, particularly climbing asparagus fern in Belmont and East Harbour Would like to see views and hill top vistas maintained Support Akatarawa Traverse Would like to see more opportunities for overnight stays in parks, particularly for undertaking conservation work Support cross valley connection in the Northern Forest but Bait line should be just a marked route (its currently an route marked with pink bait markers) Support improved trail network connections 	investigating adaptive re-uses for the five park cottages in Belmont and one in QEP (currently used for grazing licence purposes) will be undertaken via master planning processes. Two park cottages at Baring Head are in the process of restoration for public recreation purposes.	Accepted Rules for backcountry camping permission changed for Belmont and QEP. Additional action for investigation of backcountry hut in East Harbour Northern Forest added as per other submissions.
		Land disposal / acquisi	tion	
#100	Keith Johnston, Wainuwhenua Working Group	Acquisition The main limitation of the plan is that it does not make any provision for additions to parks or creating new parks. This is a major omission. The central interest of our group is the expansion of the park network to add lands associated with the Transmission Gully motorway that will become surplus after the completion of the project. The Greater Wellington Regional Council needs to commit to realising this opportunity, and others, and spelling out future in a new section to be added to this plan.	Comment: 51P and A53 d. 'Regional open space planning priorities and opportunities for the Greater Wellington park network' allow for consideration of acquisitions	Accepted in part A 53 d. to be amended to add e.g. strategic additions to the park network
		MANA WHENUA PARTN	ERSHIPS	
#388	Naomi Salomon, Te Rūnanga o Toa Rangatira	Generally supportive of the overall directions Suggests: - Stronger understanding of terms needed; conservation and kaitiakitanga are different - Mana whenua participation in implementation enabling opportunities that contribute to shaping the partnership - Access and storytelling are important as is sustainability - Support light pollution minimisation as is accidental discovery protocol	Comment: Understanding of terms noted. Working in partnership with Te Rūnanga o Toa Rangatira and Ngati Haumia is ongoing. Improving access to Belmont park, particularly in East Porirua is a Plan	Accepted Cultural Values Assessment (CVA) reference to be added to Appendix 2 and other relevant part of the Plan

Submission number	Name	- Different recognition for mana whenua, mata waka and community groups - Master planning at QEP needs to involve Ngati Haumia - Strongly supportive of the master planning process for Belmont park and connection with the Porirua Regeneration Project - Suggest AEE may also require Cultural Values Assessment (CVA)	Officer comment Noted / not accepted priority to support recreation activities, ecosystem services restoration and kaitiakitanga activities, enable the community to realise more benefits from the park and integrate it with residential areas.	Officer recommendations No change to plan Accepted – change identified
		MAI TAHI / THE WAY W	E WORK	
		Feedback on this goal is reflected in many submissions	Comment: Significant support for the desire for collaborative working is noted by the number of submitters wishing to be acknowledged as stakeholders in the Plan. The Mahi tahi/ Way we work goal is critical to Plan implementation.	
		CLIMATE CHANGE & SUSTA	AINABILITY	
#85	Karen Yung (Zero Carbon Hutt Network)	We request that Council move further and faster on its Regional Climate Emergency Action Plan to complement the Corporate Carbon Neutrality Action PlanSupport the proposal to phase out livestock grazing and change land use to that which benefits nature restoration, recreation and the climate. We urge GWRC to move in this direction without undue delay. Recommend climate change reflected in the core values section better. Propose additional core value: We proactively initiate and support natural and community-led opportunities that reduce or sequester emissions, build resilience, and support public learning and engagement on climate change issues. Propose that every instance of 'natural solutions' to climate change should be replaced with 'natural or community-led solutions'. Policy should be added to 6.7.1 to make this clear. We suggest: To support the	Comment: Accepted with edits to minimise duplication. Regenerative agriculture practices is only referenced for Battle Hill because grazing activities are progressively ceasing or significantly reducing in other parks. Existing licence agreements create some operational constraints for short term changes in practices. Renewable energy NPS is considered to provide sufficient enabling direction.	Accepted in part Additional core value added, P33 'We support natural and /or community-led opportunities to reduce impacts of climate change and support public learning and engagement'. References to natural solutions changed to 'natural and/ or community lead' on p 66. A78 add 'e, and support the community in designing and working on natural and community-led solutions'

Submission number	Name	Submission summary	Officer comment Noted / not accepted	Officer recommendations No change to plan Accepted – change identified
		community in designing and actioning natural or community-led solutions to reducing the impacts of climate change, consistent with the vision and values of this Plan. Matching actions in A78 and an extension of A79 would also be needed to enable this policy.		
		Recommend genuinely sustainable, low carbon, regenerative agricultural practices in any park farming activities. We are concerned that current land use activities in farmed areas of parks are high impact on recreation, ecology, and the climate. We think that stocking rates, reliance of aerial fertiliser and herbicide, and poor protection of native flora and freshwater values within the farm all need close scrutiny.		
		Policies and actions on truly sustainable land use management appear to be absent in relation to the other parks that currently have grazing and need to be included.		
		Support community-led renewable energy generation, ask for additional policy. Request that Belmont master planning is sped up, that indirect benefits of localised recreation for climate change be better recognised.		
		PARK SPECIFIC SUBMIS	SSIONS	
		AKATARAWA		
#29	Tim Lapwood	I am broadly in agreement with the plan and particularly with the six core goals and guiding principles of managing natural values, recreational experiences, heritage and landscape. There are a number of commercial plantations within the park which are currently being harvested, this has dramatically reduced access to the designated tracks shown on "The Akatarawa Forest Motorised Recreation Tracks 2016' issued with permits (below).	Comment: Maintenance of recreation access in plantation forest was a key topic of discussion at the public drop in session. A number of operational changes have been suggested and will be worked through with groups.	Accepted in part Ixion Motorcycle Club Inc. to be added to stakeholders
		I would encourage the implementation of all identified "Park Opportunities" in particular the cross park, long distance activities listed and the story telling around historic logging activities.	The draft Plan identifies the forest as the key place for motorised recreation	

Submission number	Name	Submission summary	Officer comment Noted / not accepted	Officer recommendations No change to plan
		I would be interested to understand the future status of the Whakatikei Headwater Swamp. The key point I would like the GWRC team to consider is that these areas have been shown to recover quickly from major commercial operations and extended periods of recreational activity and as such present an excellent opportunity to provide a sustainable recreational area, within the forest.	in the region. Further expansion of trails is not deemed appropriate, other than opening some historic logging tramways.	Accepted – change identified
		One idea worth considering is that permanent marked one-way trails be added to these areas, in particular pine plantations provide the ability to lay out a relatively high-density network of trial bike and mountain bike riding tracks, which are conducive to all weather use.		
		Supports "key destinations" to utilise authentic attractions which already exist, rather than introduce attractions which do not historically belong to the forest and are more family friendly. Suggests more access points to the forest and improving Karapoti Gorge track. Prefers 'forest' name to 'park'. Community collaboration groups are a positive step forward believe this is the only way that sustainable use of the Regional Parks as both recreational and conservation areas can be achieved.		
		Suggest that Ixion Motorcycle Club Inc. (Moto Trials) be included in the list of key stakeholders.		
#30 (also see QEP section)	Kāpiti Coast District Council	Suggest: - KCDC and Kapiti MTB Club, Coastal Crew and equestrians added as a stakeholder for Akatarawa Traverse - Contradiction between motorised recreation use and conservation of the forest but acknowledge the need for a place for this activity. Suggest improving access controls and GPS on vehicles.	Comment: New track proposals can be considered via the established Track Protocol and the considerations identified in the Plan.	Accepted KCDC, Kapiti MTB Club, Coastal Crew and equestrians added as a stakeholder as suggested New or realigned tracks to be
		 Suggest a number of new tracks – as mapped and an improved MTB track as well as signage improvements Suggest possible additions to parks via Wainuiwhenua land post Transmission Gully completion Acknowledging Otaki Lakes in the plan 	The forest an importance place for managed motorised recreation activities and the draft Plan signals this as continuing.	considered via existing Track Protocol processes.

Submission number	Name	Submission summary	Officer comment Noted / not accepted	Officer recommendations No change to plan Accepted – change identified
		- Strongly support education activities and suggest outdoor classrooms being part of regional parks	Gate access improvements are ongoing.	
			The draft Plan identifies and accommodates consideration of additions and changes to the park network such as Otaki Lakes/ river and other land.	
#84	Murray Dick	A112 supported but not actioned yet	Comment:	Accepted in part
	(Kapi-Mana Motorcycle Club)	A96, minimising effects of forestry operations on park roads. Concerned that tracks have been lost and blocked by logs	Loss of tracks in plantation forest areas has been noted by other submitters.	Refer other submission response re forest tracks and mapping
		A95 significant wetlands. Confused at GW approach Significant Wetlands, I do find it slightly hypocritical that an area like Drapers Flat, can be an pine forest for 30 years, a significant wetland immediately after, while also potentially being flooded by a reservoir sometime in the future!	Biodiversity and science officers can provide more information re wetland significance.	
#98	Andi Cockroft, Akatarawa Recreational Access Committee	The 2016 Plan update created a new map 23 for motorised recreation tracks but plantation forestry area difficult to map. As such, it was agreed for simplicity's sake that many of the shorter tracks would be omitted for the sake of clarity. Unfortunately, when P F Olsen began their operations, it became immediately obvious that their interpretation of the ARAC/GW MoU and Map-23 differed from ARAC's (and indeed GW's) Many of these tracks have been arbitrarily closed by P F Olsen, and in some instances actually supported by GW personnel. This is completely unacceptable to ARAC. Our most fundamental issue then is the reinstatement of those tracks agreed jointly between ARAC and GW back in 2016. Map-23 could remain as-is, as long as the omitted tracks are listed to confirm ARAC's entitlement to use them. Wetlands – concerned about harvesting impacts	Comment: Plan maps 3 and 4 do not provide the level of detail stakeholders are saying is required for clarity about the recreation road and track network.	Accepted Add to A111 as a. work with clubs to develop a detailed master map of trails and incorporate into MOU, supporting recreation trail clarity and safety escape routes in plantation and other areas. Notes – walking, cycling, motorised recreation clubs, TA's, forestry licensees, equestrians and others. A309, add 'Through the events programme, provide periodic access to Mt Climie by vehicle'

Submission	Name	Submission summary	Officer comment	Officer recommendations
number	-	,	Noted / not accepted	No change to plan
			,	Accepted – change identified
		Heritage – would like to see more conservation planning and		
		preservation of tramways and heritage relics		
		Birchville Dam – concerned about sediment impacts and unfair		
		treatment of recreation group activities		
		Belmont- supports gradual restoration and want to maintain event		
		access		
		Pakuratahi – would like more event access to Mt Climie		
		BATTLE HILL		
#11	Gareth Morgan	We own "The Morgans", a working farm/forest property situated on	Seek to integrate walking and cycling	Accepted
		Paekakariki Hill Rd that includes an operating 9 hole golf course and has	trails between their property and Battle	Add reference to 'The Morgans/ park
		under development walking trails, cycleways, mountain bike tracks, and	Hill	neighbours' in the notes section for
		a sculpture park – all being established within an ecological sanctuary.	Comment:	A139, A131.
		What's Our Point?		
		We submit that there are significant synergies to be achieved from	A139 refers to developing and	
		promoting a seamless boundary beween Battle Hill and The Morgans	enhancing shared trail connections. A131 Key destinations refers to	
		for recreational users. To that end we'd like to work closely with the	developing forest trails.	
		Recreational arm of GWRC to make that a reality. By so doing the GWRC	developing forest trails.	
		can better meet its public good objectives, while we're able to pursue		
		our values of enhancing the ecological value of our property whilst		
		providing a community amenity.		
		Conclusion:		
		We submit that there are significant synergies to be achieved from		
		promoting a seamless boundary beween Battle Hill and The Morgans		
		for recreational users. To that end we'd like to work closely with the		
		Recreational arm of GWRC to make that a reality. By so doing the GWRC		
		can better meet its public good objectives, while we're able to pursue		
		our values of enhancing the ecological value of our property whilst		
		providing a community amenity.		
#18 Also	Rob Hughes,	Battle Hill and Akatarawa	Comments:	Accepted in part
supports by	Mana Cycle	The draft plan is an impressive document, it covers all the interested	A131 d broadly covers trail	
submission	Group, Ashley	groups very well and we support it. We are pleased that GWRC included	development in the Puketiro Forest and	
s:	Peters, Shane,			

Submission number	Name	Submission summary	Officer comment Noted / not accepted	Officer recommendations No change to plan Accepted – change identified
#234, #235, #236, #239, #242 #278, #281, #334, #356, #382, #375	Daren Maguire, Steve Meeres, Mike, Jau Hogkiss, Peter Mitchell, Trevor Stanyon, Jason Eason, Robert Lawrence , name redacted	 mountain biking at Battle Hill in the draft plan. We look forward to working with the parks people on implementation. Puketiro is perfect venue for a small number of E bike specific tracks In Puketiro Forest, after logging, suggest I climbing track, 2 new descents and 1 connector with The Morgan's track into Puketiro Forest Reschedule action time frames as short (1 to 3 years) so proposed track layout can be flagged straight after harvesting A132 remove gates between homestead and forest and replace with cattle stops Use Battle Hill for access to Akatarawa Forest Trails maintained by Kapi Mana Motorcycle Club can be used for MTB outside events Improve Bush 257 track to a shared road 1/A106 set up a mtb / tramper camp site at the Rimu Rd picnic area 2/A106 provide a link track around the western side of Wainui to connect Campbell Mills Rd to Battle Hill 4/A126 MCG plant native trees – goal is 1 tree per metre of track built, want to do riparian planting of Horokiri Stream and tributaries. Discuss provision of pest control with MCG. Akatarawa trails lack a good trail map and trail markers Battle Hill should be developed as a park entrance to the Akatarawa Forest and have good connections to the trails developed at The Morgan's. 	Mana Cycle Group is already identified as a stakeholder. Akatarawa forest has an extensive network of tracks. A117 identifies possible opportunities for opening selected former logging tramways as shared use (non-motorised) heritage trails. Access improvements are noted in A132 The Morgan's neighbouring golf course and trail enhancement proposal provides further concessionaire opportunities. Refer submission #11. The draft Plan does not differentiate between the types of bicycles people use but recognises the need to remove entry barriers that make access difficult. The Park Bylaws address the definition of a bicycle.	A106 add 'investigate options for non-motorised users camping with toilet facilities' Map 4, add general arrow for Akatarawa Traverse route through Battle Hill and connection to 'The Morgan's'
#55	Tim Coles	Suggests Mount Wainui name is change to it 'original and correct name' Pouawka Mountain. Suggests list of other place name changes and correct of Battle Hill to Battle Hill Knob. Amend Reserve Purpose to include 'Historic'. Action A131b (p.88) amend enhance the educational experience 'and commemoration of the battle.' Change to medium timeframe Insert Policy 32a from the GWRC Parks Network Plan July 2011:	Comment: Names changes can be investigated with mana whenua and are ongoing, refer 64P. A145 can be expanded. A53 addresses reserve purpose changes but A149 can be amended.	Accepted in part 32P to be amended except where it may put cultural heritage features at risk of damage. A131 timeframe changed to medium

Submission	Name	Submission summary	Officer comment	Officer recommendations
number			Noted / not accepted	No change to plan
				Accepted – change identified
		'To present and interpret significant heritage values to the community,	A131b. Detail of storytelling will be	A145 extended to 'and other features
		except where (a.) Cultural heritage features may be at risk from damage	determined at the time. GW policy is	or places' NZ Geographic Board added
		or vandalism through increased knowledge or access.'	for bilingual signs.	to Notes.
		Suggested changes for A143 to create a new track to enable public	Public access closures have been a	A149, amend to add 'and investigate
		access to the battle site during annual public park closures for lambing.	matter of significant public concern.	historic reserve status for the battle
		For approximately 12 weeks every year visitors to the park are denied	Page 195 Stock grazing rule a. identifies	site'. HNZ, Maori Heritage Council,
		access to the battlefield due to lambing and this closure period always	that: Full public access must be	Archaeologist, historian, others added
		covers the anniversary of the battle in August. Next year is the 175th	maintained other than in	in Notes. Timeframe changed to Short
		anniversary of The Battle of Horokiri and interested members of the	equipment/agrichemical storage areas	-medium
		public will be unable to visit the battlefield on the day unless	or short, temporary closures for public	
		investigation into Action A143 is begun immediately.	safety. Grazing licences must	New action A147a 'Establish a stock
		For the entire period the Draft Plan was open for submissions access to	accommodate recreation activities.	exclusion zone on the summit of
		the battlefield was closed.	This change will avoid the need for an	Battle Hill'
		A149 suggests timeframe change and additional of other stakeholders.	additional track for public access.	Map 6, key destination site to be
		New Action in to Plan in the "Cultural heritage features and landscape	A140 No shares due to reconsist	moved to correct location
		values goal" section (p.90) to read: 'Establish a stock exclusion zone on the summit of Battle Hill Knob.'	A149. No change due to resourcing, additional parties added to notes.	
		Timeframe: 'Immediate (cattle).' Stock trampling risks ongoing	additional parties added to notes.	
		modification of the trench remnant that should be eliminated as soon	Heritage listing and controlled	
		as possible.	development zone can be investigated	
		Suggests action for NZ heritage listing and a controlled development	via historic reserve A149 investigation	
		zone. It is disappointing that as recently as 2018-19 ill-conceived works	including possible tree removal within	
		have been undertaken that negatively impact Horokiri Battlefield and	battle site.	
		right now is the last best chance to restore the integrity of the site with	Suggested grave plaque changes could	
		remedial works to reverse these alterations. Horokiri Battlefield is an	be a local initiative and do not require	
		irreplaceable heritage and cultural feature of much higher value now	an action in the draft Plan.	
		and in the future than revegetation planting and a fence, so the		
		restrictions of a new controlled development zone should be applied		
		retrospectively. The block of native tree seedlings recently planted		
		above the Bush Reserve should be removed only where they are within		
		the battlefield.		
		Map change suggested to correct location of battle site		
		Suggests new action for grave plaque rewording		

Submission number	Name	Submission summary	Officer comment Noted / not accepted	Officer recommendations
number			Noted / not accepted	No change to plan Accepted – change identified
#71	Steve Lewis (Kapiti Mountain Bike Club)	The mountain biking opportunities based around MacKays Crossing are some of the best in the Wellington region. With QE Park and Akatarawa Forest Park run by different areas of GWRC, Whareroa Farm managed by DoC, Campbells Mill Road managed by KCDC, and a typical ride incorporating some or all of these areas, a commitment from all of these authorities to oversee this recreation resource as one is at the heart of this KMBC submission. With this in mind, what would KMBC like to see from GWRC in the next ten years. -a recognition by GWRC that the use of the northern area of the Forest by the mountain bike community is an important resource, and to work with KMBC to improve or enhance this resource. -the connection through the forest, given the regional ride designation in the plan, is further expanded to include the connection from CMR entrance through to Battle Hill. This may well tie in to work going on around Transmission Gully, and these connections will become more popular as more riders of e-bikes use the Forest.	Comment: There are a range of actions in the draft Plan supporting MTB trails and connections.	Accepted Mountain biking clubs to be added to page 75 table of overarching stakeholders for Akatrarawa and QE, and Kapiti MTB Club added to A108, A351
		-a commitment by GWRC to work with the other land managers to the north of the Forest to actively promote the combined recreational resources that are available		
#385	Mark Sidebotham, Ixion MCC	It mostly concerns the Akatarawa Forest where some of our members like to go to appease their biophilia. This submission is also a call to GWRC to include us in any discussions regarding motorcycle recreation in the area. We consider ourselves to be worthy stakeholders, especially in respect of Akatarawa Forest and would especially like to be put on the list of stakeholders for this park. The Akatarawas are a precious resource for us and reduce the temptation to go riding in places we're not allowed. Ixion would like to congratulate GWRC for allowing motorcycling here and our submission is that the status quo suits us very well. Ask when e-bikes will be restricted like motorcyles	Comment: Greater Wellington refers to the Land Transport Act definition of a bicycle in Parks Bylaws. This changes periodically but defines the power limits	Accepted Ixion MCC to be added as a stakeholder in Akatarawa park

Submission number	Name	Submission summary	Officer comment Noted / not accepted	Officer recommendations No change to plan		
			Trottes, not seepted	Accepted – change identified		
	BELMONT					
#73	Beth Reille	I appreciate that grazing is important as a tool to manage land, but the commercialization of recreation land does not sit comfortably in Belmont. Recreation, and protection of our natural resources, water, flora and fauna must take precedence as per the Act. The failure of commercial farming to change and adapt over the last 10 years means it should be scaled out. Park access Legal roads running through the park have been removed from cadastre and illegally locked. Should be put under TA management. GW needs to seriously take this on board as up to now they just look the other way as it suits their farming purposes and to control the publics legal access. Horse access improvements required Waterway and wetland monitoring required	Comment: Judgeford Hill adjoining residential development may provide a significant opportunity to improve northern entry points. Stream and wetland monitoring is not currently undertaken by Greater Wellington's Environmental Science team but it may become part of the programme in future. Locking gates on legal roads will be	Accepted Access improvements are key actions in the Plan Horse riding changes proposed as per other submission response above. A177 add 'and other unformed legal roads'. The Walking Access Commission has offered support re unformed legal roads and access in their submission #50 above.		
477		Does not support aerial spraying	investigated as an operational matter in liaison with TA's.			
#77	Daniel Jones (Korokoro Environmental Group)	We support the vision and direction of the plan, with its focus on conservation, community and tackling climate change. We strongly support the phased retirement and restoration of currently grazed areas of the Park and believe that the carefully planned restoration will not only help the city meet its climate change goals but will increase it's cultural and recreational value. Suggest: There needs to be comprehensive monitoring of natural herniate values, that community should be actively involved in restorations, that some open space is retained, bike, foot access is preferable. To improve Korokoro residents' walking access to the Park, we would support the creation of a walking track into the Korokoro valley from	Comment: Korokoro Environmental Group are identified as an overarching park stakeholder on page 97.	Accepted A187 amended to include investigating a Korokoro valley to Titiro Moana Road track.		
		Titiro Moana Road. We request to be included as a stakeholder in the proposed master planning for Belmont Regional Park.				

Submission number	Name	Submission summary	Officer comment Noted / not accepted	Officer recommendations No change to plan Accepted – change identified
#92, #92,	Jamie Stewart, Friends of Belmont Regional Park, and Pareraho Forest Trust, Matt Young	The vision underlying the draft plan put forward by Greater Wellington is ambitious and inspiring. The Friends hope this submission reflects our enthusiasm that our wider community grabs this opportunity with both hands, shapes it, and becomes richer and stronger for doing so, in the best sense. As the Friends of Belmont Regional Park we reaffirm our commitment to bringing groups together and fulfilling our role in the future of our local hills, valleys and communities. As grazing reduces, space also becomes available for communities. It becomes possible to create better walking and cycling trails, encouraging the practice of low-carbon local recreation. The growing pursuit of ecological restoration recreation, the active care for our environment, is enabled. Reforestation can be passive, when grazing is removed. The effectiveness of this has been proven over the last generation as viscerally evidenced by the Remutaka Hill, Eastern Hutt Hills, Makara Peak, Mt Kaukau and any number of other Wellington landmarks. Reforestation can also be active, establishment of pioneering shrublands - or green firebreaks/seed sources, supplementary planting of keystone and missing species and active care for forests to manage weed invasion and encourage diversity. These approaches can (and inevitably do) work together, but they require action, commitment and the overcoming of organisational inertia. Appropriate scale nurseries can and should be created where the reforestation need exists: Hill Road, Baring Head, QE2 Park, Battle Hill etc. Supports key shifts and identifies that narratives matter. Supports farm building repurposing for community groups and overnight possibilities. Concerned about freshwater impacts from storm water and urban waste water.	Comment: With community involvement, master planning will be a key step in developing shared narratives for the future of the park A196 mana whenua will lead this process. Existing policies address sustainable and local recreation	Accepted in part Page 28 additional text 'as do plan proposals for increased access to the parks for local communities providing increased opportunities for low-carbon recreation'. 'to lead the transition to a low-emissions society' added to Objective 20. Page 23, section 2.3 'and community led pest control initiatives' added

Submission number	Name	Submission summary	Officer comment Noted / not accepted	Officer recommendations No change to plan Accepted – change identified
		Suggests change to A196 about dual naming, section 2.5.1 and actions A91. Suggest new policy to add recreation to climate change policy. Request change to 2.3 to recognise the opportunity of community led landscape scale pest control initiatives.		
		The Friends offer to support and facilitate further community group engagement in conversations and decision-making that may need to take place prior to, during and following master planning.		
		The Trust was recently informed that GWRC intends to delay the retirement and reforestation of the area of Belmont Regional Park west of Transmission Gully, because GWRC was "not ready". Why not? And what is being done to ensure the climate emergency declaration is more than just words?		
#95	Kena Duignan, Wesley Community Action	Support East Porirua in restoration priority one, aspirations for partnerships and collaboration, plans for reforesting and regenerating park environments. We would like to explore how to support: • use our parks infrastructure and resource to uplift communities' aspirations for their environment and also include skills building, education and jobs? • extend Belmont Park north into Waitangirua so that the people in that community can also access and support the regional parks? • support citizen science opportunities for locals to grow their knowledge and connection with their local environment? The community in Porirua East report to us a strong desire for connection to te taiao but that they currently do not have easy access to high quality, large scale, nature spaces. We are starting to work with a coalition of groups and people who are building momentum around the idea of a ngahere korowai – a large scale reforestation and protection of the environment around Porirua East. We are also sharing in this submission an idea that is forming in Porirua East and would include the western side of Belmont Regional Park. This idea is called the Ngahere Korowai.	Comment: The inequity of access to Belmont Park and green spaces was recognised via the preliminary consultation process for the plan. Collaborative, ground-up type master planning process will help facilitate answers to these questions, as will opening the main access to the park at Waihoura Crescent to allow the public to explore and start to envision future states and options. The timing of Ngahere Korowai is a good fit with planned changes for the park.	Accepted A199 amended to include 'including Ngahere Korowai, a large scale reforestation and protection of the environment around Porirua East'.

Submission Name number	Submission summary	Officer comment Noted / not accepted	Officer recommendations No change to plan
number		Noted / Not accepted	Accepted – change identified
	The Parks Network draft plan is in line with this idea and would support it well. The management of the park network is a massive job, that needs more than just Greater Wellington to achieve well. We have many groups, iwi, rōpū, individuals and organisations in the Wellington region who have much to contribute. We believe that it is not good enough to just manage things as status quo. We have a responsibility to future generations to enhance the world and communities that they will inherit.		
#96, #101 Quentin Duthie , Hill Road Community Group, + personal submission	 I commend Greater Wellington on a draft plan with great vision and a strong set of core values Support actions to improve access into the park, restoration, freshwater quality, more monitoring, State of Parks monitoring, community input to AEE assessments, keeping cattle out of streams, no farm closures, less impacts from spraying etc Would like to be able to dog walk in the park Suggests a range of text changes such as 'we' also includes the public – tātou rather than mātou, restoring nature rather than natural heritage, people rather than visitors, recognising the proximity of population to the park, name changes, recognising Old Belmont Road, predator free groups, science led/ guided Rename the Core values and park characteristics list "Key features and characteristics", The list here is one of physical features and characteristics Recognise that the Puke Ariki track only enables a traverse when it is not closed for lambing. It's importance as a regional trail is severely diminished by this restriction Speedy's Reserve access has a bus A159 and A160 for master planning are not consistent A164: Tautoko, add (here or elsewhere) "and collaborate with community groups on citizen science freshwater monitoring and riparian restoration. A166 suggested addition of community 	Visitors was replaced as much as possible and can be further checked. Climate change action change as per Hutt Carbon Network submission. Some text changes accepted, others maintained for consistency with other objectives. Draft Policy 22P and grazing Rules now prioritise public access A166 community groups are in the notes, other stakeholder list amendments noted Refer other comments re add camping to page 190 e. for investigation through master planning A177 addresses investigating Old Belmont Rd opportunities Master planning plan references for	Accepted in part Page 94. 'and large residential communities surround the park', 'and much of the Puke Ariki range of maunga' added to description Page 84, Old Belmont Road added Predator Free Groups – added as Key Stakeholders for all parks Core values and park characteristics list renamed 'Key features and characteristics' for all parks P 98 under Restoration add 'Expanding council and community pest control efforts to improve the healthy and diversity of forest flora and fauna' Page 99, Speedy's Reserve added A159 and A160 reviewed and revised for consistency. Add text to bullet point 6. "such as food, bike hire/

Submission number	Name	Submission summary	Officer comment Noted / not accepted	Officer recommendations No change to plan
			-	Accepted – change identified
		groups, A169 add predator control. Suggested stakeholder list amendments - Consider creating a basic camping area, or even a tramping hut, high in the park near a taumata - Restricted Activities - suggested limited notification to key stakeholder groups - Interested to know how master planning will actually work	planning process are not yet fully determined. However the master plan for Western Belmont park will precede the eastern areas of the park in order to make the most of synergies with adjoin PCC/ Porirua Development opportunities, coincide with the current grazing licence expiring and ensure an appropriate level of focused engagement with the communities of eastern Porirua who have experienced limited access to the park.	shuttles and other appropriate concession activities, plant nursery/ restoration project hub, visitor accommodation, artist in residence/ studio's, 'remakery' / sustainability centre, indoor recreation facility'. This will facilitate permissions via PCC District Plan for Open Space Zones. A164 add 'and collaborate with community groups on citizen science freshwater monitoring and riparian restoration' A169 predator control added A178 'and connectors to Hill Road' added Restricted Activities, Page 214 add 'All significant new Restricted activities
				and all renewal applications will have limited notification to mana whenua and key stakeholders'.
				Backcountry camping Rule section changes as per other submission changes and adaptive re-uses of park cottages explored through master planning.
#102	Tim Matthews	Supports key shifts, would like to be added as stakeholder for three	Comment:	Accepted
	(Kainga Ora)	parks. Would like to be involved in master planning early in the process. Kāinga Ora should be engaged to discuss new features near our land holdings, so that the development potential and amenity of our	Park level values can be defined by/ with community in master planning.	Kāinga Ora – Homes and Communities added to overarching list of park
		property is protected and vice versa for the park itself.	Master planning can be combined if resources permit however the eastern	stakeholders for Belmont, QEP and East Harbour

Submission number	Name	Submission summary	Officer comment Noted / not accepted	Officer recommendations No change to plan Accepted – change identified
		Kāinga Ora also supports the Council identifying opportunity to work collaboratively on the master planning for Belmont Regional Park. It should be noted that staff from both organisations have already started this engagement. Suggests additional value identification at a park level All values given to certain features, or the regional parks as a whole (e.g. ecological, cultural or heritage values) should be identified through a valuation process to determine their worthiness of protection. Suggests master planning is combined and not separated between east and west, bringing forward Waihoura Crescent entry opening and adding more actions to ensure an equitable approach for the Porirua side of the park in key destinations	Belmont grazing licence expiry in 2025 currently constrains short term land use change	A170 j. changed to short term A170 replace Pareaho Trust in Notes with 'Park and community groups' J. Add 'for conservation, recreation and community purposes including concession activities' A170 k. added, work with community to develop Ngahere Korowai, a green town belt for Porirua to support connection to te taiao and ecosystem health
#325	John Flux	A minor point is the repeated reference to 64 magazines/bunkers. According to the original army plans, and my work for the past 50 years on starlings nesting in 42 of these bunkers, there are only 62: 51 labelled 1-51, 8 smaller ones in a short row, 1a, 44a, and 44b. There may be confusion because a farm manager about 30 years ago re-numbered the bunkers in white paint, and changed some of the original numbers.		Accepted: Bunker number to be amended to 62
#332	Paul Neason	I like that there is an indication that there will be improved access to the park from the surrounding suburbs. The Major Drive entrance especially is in dire need of some love. It currently is weedy, with little parking and seems to be popular for fly-tipping in the stream, yet is the closest entrance to the park from the city. Could there be specific mention of improvement to the Major Drive entrance in the plan? I note that the intention is to phase grazing out. While grazing continues, and if any grazing is to remain into the future, it would be great to see more environmentally friendly farming practices such as fencing/planting out the waterways, and avoiding aerial spaying	Comment: Annual farm plans are required as part of the grazing licence and can include operational changes to support sustainable land management practices in farming methods.	Accepted A178 'and amenity at Major Drive, Kelson' added

Submission number	Name	Submission summary	Officer comment Noted / not accepted	Officer recommendations No change to plan Accepted – change identified
		herbicide in the stream catchments. I feel Greater Wellington should be showcasing best farming practice through its farms.		
		Referenced in other subr	missions	
		EAST HARBOUR		
#74	Lee Hunter,	As an overview, the Tupoki Takarangi Trust (TTT) in general supports	Comment:	Accepted
	Tupoki Takarangi Trust 1996	the draft network plan. Several of the actions impact upon the TTT as a permanent mana whenua landowner, and is a separate entity from mana whenua, tangata whenua and iwi. The TTT and its descendants are of Te Atiawa iwi and Ngati Tawhirikura hapu hailing from Te Tatau o Te Po Marae. As such, we are also part of Taranaki Whanui and Te Runanga o Te Atiawa. For context, you should be aware the TTT is a subset of the before	Support noted	A250 The Great Harbour Way changed to <i>Te Ara Tupua</i> .
		mentioned iwi organisations and integrate with all of these on a regular basis. Identify support for various actions. Identify that The Great Harbour Way should now be superseded by the name of Te Ara Tupua.		
#27	Terry Webb, MIRO	There is a lack of a compelling vision in this document—things are too generic and it lacks a sense of urgency. Lakes block still plagued with sheep, goats, cattle, deer and rabbits. More emphasis and action on pest management required to support native species recovery. We would like a feasibility study undertaken on the construction of a deer fence, running along the Park boundary from Burdans Gate to the southern end of the Wainuiomata urban area. MIRO strongly supports item A271 (p. 127) to improve fish passage to and from the Parangarahu Lakes. This has been talked about for many years—we are keen to see some action! MIRO is very supportive of improving the visibility of Park entrances, especially on the Wainuiomata side—higher use of the Park builds a constituency of support for its continued restoration. The issue of improving access to all parts of the Northern Forest requires balance. If the Gollans Stream baitline (item A239, p. 123) was to be improved, better (and alternative) marking of the existing trapping route with	Noted. Feasibility study proposal not accepted The present focus is to be maintained with ongoing community support.	Accepted A95 add bullet point Improving fish passage throughout the park in line with the New Zealand Fish Passage Guidelines

Submission number	Name	Submission summary	Officer comment Noted / not accepted	Officer recommendations No change to plan Accepted – change identified
		minimal clearing is strongly preferred over highly developed tracks with bridges		
#48	Felicity Rashbrooke (East Harbour Environmental Association)	We believe that the health of the natural environment, not recreation, should be the primary concern of this management plan. In this context we applaud the phasing out of livestock grazing which has such damaging effects on our natural environment. In particular we do not support the use of the Pencarrow Coast Rd for tourism. Suggest: - Maps 11 and 12 need correcting - A hierarchy of tracks and routes and how they should be maintained needs to be incorporated - New tracks are kept to a minimum - A greater commitment to noxious plant removal - Fire threat monitoring, possibly by drone use - Storytelling is kept to a minimum - Avoiding steps on Ferry Rd Track, A237 - Dogs should be on a lead at all times Support: - A221 marked route to Wainui coast road and A231 - Phasing out deer and pig hunting in the park by 2025 - A241 track circuit at Parangarahu Lakes Does not support: - Cutting trees to maintain views , changes to A239 Bait Line track - Use of e-bikes at the Lakes	Comment: Pencarrow Coast Road is managed by Hutt City Council and other sections of vehicle track by private land owners. Track maintenance methods are outside the scope of the management plan and determined operationally in liaison with community groups. Dog rules for on or off leash areas are determined on a park by park basis. Greater Wellington does not differentiate rules based on the type of bicycle people ride. E-bikes are managed by in the same manner as other bicycles with a focus on minimal impact user behaviour. The definition of a bicycle is defined in the Land Transport Act and referenced in the Parks Bylaws. Drone use is not permitted over wetlands.	Accepted Maps 11 & 12 to be updated A237, reference to steps to be removed
#16, #208, #230, #355, #350	F & J Vickers, Maria, Allison Gandy, Rob Lee, Brendan, Rob Lee	Northern Forest A237 + A239 In favour of maintaining harbour views from key vantage points Support A237 We see the merit in creating a loop track by connecting the Korimako Road and Kereru Road tracks at approximately 180m	Comment: A237 – no need to add gravel or steps on tracks above Korimako/Kereru Rd connection or Ferry Rd track Comment:	A237 accepted remove reference to steps
		elevation. We are sure many day visitors are frustrated at the current	A239 – says 'investigate upgrading'. The track is already established and	

Submission number	Name	Submission summary	Officer comment Noted / not accepted	Officer recommendations No change to plan Accepted – change identified
		offerings, as being either too easy or too difficult. A route that would take 40 minutes to an hour to complete would be a welcome addition. A239 Bait line track. If a cross-valley track was to be established, our concern would be that mountain bike groups might then exert pressure to upgrade this to form a track connecting Eastbourne and Wainuiomata.	marked with pink bait line markers. Upgrading could simply include the addition of orange (NZ Standard) route markers.	
		For me as a resident/tramper and mountain biker, the thing that needs to be changed in the draft is the increased access to the Northern Park on the south side of the Wainuomata Hill Road for mountain biking. As someone who grew up walking Rata ridge once a week as a child and far into my adult life, the access that mountain bikers have gotten to this area is absolutely DESTROYING the forest. It has gone from a beautiful walk to being horribly erroded and muddy and with a lot of bikers not abiding to the rules set out at the start of the track. ' as much as I love the idea of a route down Gollans stream, this WILL get used by mountain bikers and will damage an even more valueable ecosystem and that damage won't be able to be undone. This comment refers to A239.		
		Please consider adding a feasibility study for a up and downhill mountain bike track to the north of Point Howard water reservoirs at the end of Howard Road based on the preferred route detailed in the 2015 Kennet Report. This will provide access from the Eastern Bays into the park i.e. the ridge line and Wainui Trail Park. The Point Howard Assn recognizes that the walking trails up to the ridge line in the Northern Forest are not suitable for mountain bikes, a dedicated MTB track may alleviate any potential conflict on these tracks. It also supports the plan's objective to get people out and enjoy the park		
#64	Linda Mead	Suggests a hand cut route and provides a map: In East Harbour Regional Park there are few tracks that do not involve a lot of climb. I would like to propose a track that contours and cuts out 80 to 90 m (about half) of the climb Starting from Muritai Park, this would need to follow the new track for a short distance so that when it	Comment: This was discussed in detail at a consultation drop in session and deemed to be worthy of investigation.	Accepted A237 to be split as investigation options for a, ferry rd track, b, Moana

Submission number	Name	Submission summary	Officer comment Noted / not accepted	Officer recommendations No change to plan Accepted – change identified
#121, #309, #328, #343, #344, #361, #362, #367, #368	Thomas Adams, Anna Lambrechtsen, Ben Wilde, Nick Kennedy, Dan Forster , Brenda Rosser, Gordon Maxwell , Caleb Smith, Dan Sharpe	starts to follow the contours it is above private property. This could then follow around the hillside to the McKenzie Road track. It would add different options for locals to walk and also add a lower level option for people walking the tour of Eastbourne. I think it would add to the range of tracks available and be popular for walkers and runners. Suggests track maintenance standards are amended for different track categories less mowing to protect native species such as orchids. It all seems good. I strongly support A235, Fire break alternative, and think this should be expedited. The existing alternative 4WD is very slippery when wet and high speed when it is not, causing a potential for significant user conflict and harm. Request that rather than this being a medium term (4-7 year opportunity) that given this has been under discussion for 3+ years already it be considered for implementation in the short term.	Noted, ongoing work with community groups re track maintenance. Comment: A235 is 'Fire break alternative. Investigate a shared track for walking and cycling as alternative to the Fire Break Track between Stanley Street, Wainuiomata and the Zigzag Track'.	Accepted Change to 'Short-medium' term
#241	The Eastbourne Community Board (ECB)	Northern Forest The Eastbourne Community Board (ECB) supports the draft plan in general and GWRC's consultation process. We suggest the following amendments to the draft plan: Page 119: Add ECB to the list of abbreviations - we note the Wainuiomata Community Board (WCB) is in that list. Add ECB as a partner/stakeholder to the following actions (green column on the action table). These are areas where ECB is already active, and where ECB can assist GWRC, for example by consulting with residents and encouraging support from residents for working bees, etc: A203: Raising awareness, A204: Pest plant and animal threat reduction, A209: Dotterel protection, A215: Vehicle parking at Burdens Gate, A217: Trail connections between the three areas of East Harbour, A223: A new lower-level trail in Days Bay, facilities at Butterfly Creek and improvement of the main ridge track, A225: Signage from Muritai Road		Accepted ECB to be added to stakeholders Spelling of Muritai Road to be corrected A247 – Add Distance markers from Burdens gate to Lake Kohangatera entry gate.

Submission number	Name	Submission summary	Officer comment Noted / not accepted	Officer recommendations No change to plan Accepted – change identified
		(note the correct spelling of Muritai), A231: Link tracks at Point Howard, A239: Gollan Stream track - we note that WCB is listed here but see this as being of equal importance and relevance to Eastbourne residents and ECB, A247 and A248: Signage and bike trail at Parangarahu Lakes.		
#35	Colin Ryder	Baring Head - Does not support restoration. Suggests heritage values will be lost - Concerned about fire threat - Suggests a more flexible grazing approach - Supports proposed footbridge over the river - Supports collaborative working - Other comments re goats, deer, fishing and appendix heritage	Comment: Refer Heritage NZ submission (#14) re Baring Head and restoration and protection of heritage values. Refer plan actions re preparation of fire threat management plan and restoration plan.	Accepted in part Refer proposed Rule changes for fishing rules to protect native fish
#54	Paula Warren, Friends of Baring Head	 strongly support the emphasis on collaborative processes in the Plan We support the proposals related to fire Bridge for bikes, walkers, more toilets, car parking, a toilet at Fitzroy Bay, nature play, trails, Do not support: master planning because plans take too long phasing out grazing around the lighthouse complex to provide a firebreak, maintain nationally important geomorphological features more visible within the park and from Wellington, see lambs and maintain grass in overflow car park area by the bridge suggest new text to support ongoing stock grazing activities and that leases are utilised Farm management requires the use of dogs Suggest passive restoration is not possible because of mouse numbers and rabbits Would like Map 17, high level restoration priorities removed because it doesn't match the Friends priorities A211 would like to see collaboration with the Friends to develop the KNE plan, fire threat reduction, reducing grazing pressure and predator control Suggest rule changes via A213; prohibiting fishing of native fish. Suggests volunteering related action 	Comment: Planting 'green fire breaks and grass mowing by mechanical means are other common methods of seasonal fire threat reduction and used in other parks. The draft Plan allows for grazing activities where there are demonstrated conservation or recreation benefits, e.g. low stock numbers of sheep to mow the grass or support restoration efforts. Heritage plans for the park identify that it is the views from Baring Head that are significant, not of the headland. Refer page 115. HNZ quote. Not accepted re phasing out grazing. This is to meet climate change and habitat restoration objectives. Leases are not utilised for grazing activities because they further limit	Accepted in part A272 to be changed to include 'Work collaboratively with' and new bullet point 'sharing expertise and knowledge' FOBH added to all sub actions in A211 A213 changes accepted, in part 'Improve the health of the Wainuiomata River and its margins by: a. investigate removal of barriers to gravel inputs b. Adding habitat elements such as logs c. Planting riparian margins d. Managing pest plants' Refer proposed dog Rules additional text above.

Submission number	Name	Submission summary	Officer comment Noted / not accepted	Officer recommendations No change to plan Accepted – change identified
		- Dogs in the park or prohibiting deer and pig hunting Suggest changes to A252, A256, A257, A258, A259, re the lighthouse complex, a road that can accommodate buses and storage space, gate keys for disabled people to drive into the park, wheel chair access close to the coast, visitor number monitoring, track from the lighthouse to the coast. Also suggest a seed bank approach. Suggest land swaps are a managed activity and an additional action for unauthorised uses in the park. Suggest marine conservation included (outside park boundaries)	public access which is not appropriate. The direction of the plan is to enable public access as an overarching priority. Refer action A5, page 41 which refers to developing a planned approach to phasing out stock grazing. Map 17 is high level and not intended to be interpreted literally in guiding detailed restoration work. A211. Refers to developing a restoration plan with the Friends. KNE plan development is outside the scope of this management plan but does include consultation processes. Park Bylaws address native species removal and unauthorised uses. Volunteer related actions are already addressed in the draft Plan. The Plan is long term. Dog walking is a primary recreation activity and can be accommodated in as grazing activities are phased out in recreation and scenic reserves. A252 reflects existing restoration	P228 error noted for change A72 add 'and share reference information freely including reports, plans and research on the website'.
			programme work developed based on heritage and landscape plans. Events are not precluded. Volunteer overnight stays are already accommodated. Other actions changes suggested	

Submission number	Name	Submission summary	Officer comment Noted / not accepted previously reviewed and are either already in place or not considered appropriate.	Officer recommendations No change to plan Accepted – change identified
			Land swaps retained as a Restricted activity for a consistent GW approach.	
		PAKURATAHI		
#15	NtrailZ Kevin Blair	Outlines trail development proposals Suggests: Toilets at Plateau Rd car park, Pump track/ gravity fed in the lower MTB area, bike wash station	Comment: Trail suggestions covered on map 22.	Accepted New action before A307: 'Undertake a master plan to investigate a range of improvements for parking, amenity and facilities in the Tunnel Gully and Incline Road entry areas'. Long term. Notes — mana whenua, park stakeholders. Amend A307 f Tunnel Gully MTB hub key destination'trail head facilities such as toilet, bike wash down and pump track in the vicinity of Plateau Road car park area'
#373	Rimutaka Incline Railway Heritage Trust	The Trust asks to be consulted when decisions are made on rail historic heritage assets in the Pakuratahi Forest Park as a stakeholder with rail heritage expertise. Other organisations should also be consulted on the conservation and use of these assets, including Heritage NZ, Rail Heritage Trust of NZ, Friends of Fell, Department of Conservation.		Accepted Trust to be identified as a stakeholder Also refer Heritage NZ submission proposed changes
	1	QUEEN ELIZABETH PAR	K (QEP)	ı

Submission number	Name	Submission summary	Officer comment Noted / not accepted	Officer recommendations No change to plan Accepted – change identified
#109	Atiawa ki Whakarongotai Charitable Trust	Supports a range of proposals and suggests a number of recommendations. The Trust does not support the use of the Park for large community events such as music festivals, as these events will negatively impact the surrounding ecosystems. Events that will have negligible impact to the environment such as community mass planting and sports days is a better use of this ecologically diverse space. The Trust supports events and recreational activities that will allow those from all economic backgrounds to participate. Support story telling but want to be involved, would like walkways moved away from the coast, support wetland restoration and ceasing grazing activities. The Trust believes that it is inappropriate to utilise recreation reserve land for farming that commercially benefits a very small portion of the community but generates adverse effects for the entire community. The Trust asks that the Plan does not attempt to please all parties and instead focuses on phasing out grazing to restore the environment back to its natural state. The Trust would like the Plan take one step further in committing to phasing out all grazing within 50m of the Whareroa Stream so that these other restorative actions can be maintained into the future. Suggest Kaitiakitanga Plan will support management of the park and give effect to the plan and seeks involvement in restoration planning and science knowledge sharing	Comment: Riparian set backs will become less important as work progresses towards phasing out stock grazing across the entire park. The draft Plan contains policy supporting phasing out stock grazing on a pragmatic, paddock by paddock, basis to avoid the need for further public capital investment in stock fencing infrastructure. It also identifies policy to meet and exceed regional and national standards. Wide riparian margins can be established where appropriate. Key dates for ceasing stock grazing activities across the park have not yet been determined by Council.	Accepted in part Working in partnership with mana whenua is a core part of master planning and ongoing park management. Atiawa ki Whakarongotai's Kaitiakitanga Plan will be an important guiding document.
#2	Juanita Crossland	Would like motorhome campers to be able to stay overnight at QEP utilising existing toilet facilities	Self-contained motorhome camping in QEP	Accepted. 'Investigate self-contained camping options' to be added to A327 master planning
#19	Kāpiti Coast Biodiversity Project	Predator proof fencing for lizards is being investigated by the group for QEP.	The final Park Network Plan will ideally mention the potential construction of such fences within regional parks.	Accepted New action after A5 'work with others to develop predator proof fencing or

Submission	Name	Submission summary	Officer comment	Officer recommendations
number	Name	Jubinission summary	Noted / not accepted	No change to plan
number			Noted / Not decepted	Accepted – change identified
				other options in appropriate locations to support biodiversity recovery of lizards, birds and other species'
#30	Kāpiti Coast	Support national park city proposal. Suggest:	Comment:	Accepted
	District Council	 strongly support wetland restoration and native forest native vegetation in preference to exotic suggest dune restoration should be a higher priority than identified oppose horse riding permit coastal track should be maintained support bike skills track, links to other parks and other cycling/ trail proposals support master plan and ask to be identified as a stakeholder support Raumati end of park enhancements suggest some consideration be given to motorhome stays in the park strongly support equestrian uses and facility improvements would like to see dedicated bridle trail in the park 	Masterplanning will consider the detail of many proposals in the draft Plan.	KCDC to be added as a stakeholder in master planning.
#44	Cary Simpson			Assented
#44	Gary Simpson, Te Araroa Wellington Trust	Our interest is specifically Queen Elizabeth Park as Te Araroa travels through the park. Our concern is that reference to Te Araroa is made only on the map on page 169 of the plan. There is no narrative description of Te Araroa in the plan nor does it feature in the list of activities and amenities that are available within the park.		Additional reference to Te Araroa to be added on pages 159
#52	John Andrews	This submission is made intentionally without any reference to any guidelines, pre-formatting or other submission requests. It is a long term vision that may take longer than ten years to unfold. The broad areas of recommendation are highlighted in bold script and cover the following topical areas: - Appreciation and acknowledgement of achievements and changes to date - A deeper and more integrated theme for QERP - Species Management – Flora, Fauna, and Avifauna - Cultural and Social Heritage - Education and Recreational Development Suggests that GW:	Comment: There is scope for more storytelling in the park particularly as wetland and terrestrial restoration activities advance Dual naming is proposed for the park, not name change. Storytelling suggestions can be further utilised via master planning and other processes	Accepted Rule change proposed re white baiting.

Submission	Name	Submission summary	Officer comment	Officer recommendations
number			Noted / not accepted	No change to plan
				Accepted – change identified
		- Consider the concept of TimePaths, or windows in time, using		
		storyboards, static displays, dinosaur models, educational structures		
		or a children's prehistoric adventure playground and further historic		
		heritage story telling such as whaling and family stories and taniwha/		
		Maori mytholigcal creatures/ storytelling		
		- Ban the practice of whitebaiting		
		- Re-wets the former wetlands and regularly water tests streams		
		- Continues bee concessionaires		
		- Retains QEP name		
#81	Kat Thorstrand	There is no doubt that this plan is a dramatic and welcome shift in	Comment:	Accepted in part
	Mitchell and	thinking at a time when transformational change is necessary. The	Reducing emissions is a priority of	A328 modified to add 'rewet peatland
	Wayne Mitchell	policies and actions are important.	GWRC and the LCAF will allow park-	to stop further degradation and
		The concern we have is that whilst many of these policies and actions	wide restoration works to commence in	undertake riparian planting
		are important and in some cases critical, there is no commitment to	the short term and be ongoing.	throughout the park
		completing these actions nor are the timeframes anything more than	Refer Grazing licence rules and public	tilloughout the park
		indicative.	access priority, page 195.	
		maicative.	access priority, page 193.	
		Sections 6.2 and 6.7 are key, give thorough coverage, scientific, all the	A range of trail opportunities will be	
		reasons to rewet peat. However there are a few more points that are	considered in master planning. The	
		not specifically mentioned that we believe raise the nature of related	northern area will require significant	
		actions to critical status. RAMSAR wetland references.	focus to facilitate public use and	
		No peatland should be grazed.	enjoyment and consider options for pony club relocation to drier ground (as	
		GWRC gained approval in September to restore 73 hectares of peatland	per their previous request)	
		in Queen Elizabeth Park. The proposal took 4 months to prepare and	per their previous request,	
		gain approval, also by the way demonstrating that for wetland plans	Refer A81 re regenerative agriculture	
		there is a shortened process available. The scientific justification was	practices for Battle Hill	
		clear and well written. However the proposal made no mention of the	produces for bactic filli	
		remaining peatland, which is estimated at 85 hectares. The justification		
		contained in the proposal applies equally to the remaining 85 hectares.		
I		The submission made no mention of the Reserves Act which governs the		
		Park.		

Submission	Name	Submission summary	Officer comment	Officer recommendations
number	IVAILLE	Jubiliosion sumillary	Noted / not accepted	No change to plan
Hamber			Noted / not accepted	Accepted – change identified
		Climate Change		Accepted – change identified
		Climate Change		
		Climate change indicators are getting worse. Our plans need to raise		
		the criticality of mitigation actions. GWRC is no stranger to the climate		
		change arguments. This is urgent. For every year that the peatland		
		remains drained, it emits CO2 and it will take another 15 years for the		
		CO2 produced to be reabsorbed. So if GWRC continue to graze this land		
		for another 3 years, it will take 45 years for the lost carbon to be		
		reversed.		
		Rewetting of peatlands is a much higher priority and more aligned with		
		the Reserves Act than grazing. Action A328 should be modified to allow		
		or propose that interim rewetting is encouraged where possible to stop		
		further degradation. For any remaining non-peat area that may be		
		grazed, the PNP should state that; Extensive riparian planting should be		
		undertaken before grazing commences.		
		Limited Assess The surrent formalism licenses anding October 21		
		Limited Access. The current farming license, ending October 31, effectively severely restricts free public access to 60% of the Queen		
		Elizabeth Park. The current implementation of this is such that access is		
		in effect not possible without considerable effort and pre-planning. The		
		requirement should be that recreation should take precedence. Access		
		needs to be free and unrestricted unless temporary notices are placed		
		to control access for limited periods.		
		to control access for innicea perious.		
#83, #106	Russell Bell, +	- Asks that GW manage QEP in accordance with the Reserves Act,	Comment:	Accepted in part
	Friends of	putting conservation and recreation first	Planning for restoration work via the	Add to A8 a. map ecological corridors
	Queen Elizabeth	Doesn't support spraying, heavy grazing,	LCAF and master planning should be	within and connecting to parks
	Park	Supports more focus on ecological corridors and suggests mapping	able to address many of the requests	
		required as per current Plan.	identified. Other issues raised can be	
		Requests x 26 to	addresses operationally or via other	
		- Focus on recreation over grazing, public access over closures,	planning processes such as concession	
		speedy peatland restoration and re-wetting before weed spraying,	licence renewal processes. AEE	
		excluding key areas from grazing in discussion with the Friends,	requirements have been added in the	
		riparian planting before grazing, protection of the spring in the	Rules of the draft Plan.	
		Stables lease area from grazing, grazing not farming, consideration		

Submission number	Name	Submission summary	Officer comment Noted / not accepted	Officer recommendations No change to plan Accepted – change identified
		of recreation proposals in master planning, cattle exclusion from horse grazing area, loss of public access is minimised, monitoring is undertaken, contracts are scrutinised and honour RA, riparian strips are honoured and scientific advice sought, grazing effluent barriers investigated, sand blow outs revegetated, all wetlands protected from grazing, beehives treated like grazing and removed or kept small, fish barriers addressed, that rangers don't shoot grey ducks or pukeko, restoration priorities focus on peat, sand bottom wetlands then waterways, public input sought for resource consents, master planning undertaken by planning group. Request 3 That the land available for a grazing licence is not decided upon until all recreational and conservation (including climate change opportunities) are removed and that this is preceded by an opportunity to see the land that the public have had no access to for 10 years. Request 9 That the ecological corridors described by the Friends of QEP be added to the PNP and implemented forthwith. This was agreed to 10 years ago and are shown in the current PNP but GWRC Parks has not progressed this. Concessions should be divided into two types. Those that provide recreation such as pony clubs and those that don't such as bee hives. In fact bee hives are essentially farming and seem to be driven by a desire of GWRC to make money. Those that provide recreation should essentially be helped to set up. But the potential for adverse effects to the park should be assessed	Ecological corridors. Biodiversity advice is to adopt a holistic approach to parkwide restoration, maintaining areas of open space where appropriate for recreation or landscape value. Whilst corridors are a priority, particularly riparian areas, the overall approach in the plan is park-wide restoration work. Rules relating to grazing identify the requirement to prioritise public access. Bee hives are identified as a restricted activity requiring AEE in the draft Plan. Bees are now identified as a Restricted Activity with AEE required. They	
#70	Henry Brittain, Wellington	Suggest: - Development of fire response plans is prioritised	Comment:	Accepted
	Tramway Museum	 Development of the response plans is prioritised Improved signage in McKays Crossing entry area is developed in liaison with stakeholders Akatarawa Traverse identified as long term. Suggest earlier. Disappointed that a possible train station at McKays is 'dismissed' as a remote possibility P165, A349. 	Routes already exist for Akatarawa Traverse so it can be changed to short – medium term, particularly with significant community group support for implementation (evidenced in other	A100c to be changed to short – medium term

Submission number	Name	Submission summary	Officer comment Noted / not accepted	Officer recommendations No change to plan Accepted – change identified
		WTM looks forward to being a positive participant in the planned Master Planning exercise noted on p.44 and elsewhere in the PNP; but it is essential that this really does take in the diversity of ideas and views which will be expressed. Experience shows that it is all too easy for these well-intentioned strategies to turn into top-down exercises with "community reference groups" becoming little more than tokenistic figleaves. The guiding principle should be reinforced as set out on p.27: "supporting, recognising and rewarding the efforts of volunteers is critical to GW's success".	submissions). Map 4 shows the route to the coast.	
#103	Bruce Henderson (KCDC Cycleways, Walkways, Bridleways Advisory Group)	Supports plan directions. Suggests a more all-ecompassing approach to including horse riding as a permitted activity on all parks where practical, including equestrian groups in discussions when developing new/existing trails Where camping areas are to be established, include paddocks and/or pens for horses so horse riders are also able to undertake this activity Minimise entry obstacles to parks for horse riders. Currently riders need keys, fobs and phone numbers to gain entry to different parks. This is cumbersome and difficult to understand. Therefore, establish a working group, including riders to develop one consistent system without the need for any permit system Develop parking areas with, signage, hitching rails, mounting blocks, wash down areas and manure bins at all trail heads where topography and space permits Develop access points in Belmont Park (as above) with long term planning for access from the Pauatahanui side (Bradey or Belmont Roads).	Comment: Changes are per other equestrian related submissions	Accepted Managed camping via permit application identified for QEP and Belmont in Rule changes Page 77. Add Kāpiti Equestrian Advocacy Group to the list of park stakeholders
		WAINUIOMATA		
#262, #52	Mike Jackett	There is no obvious reason why the area to the left of Reservoir road between the gates and the lower dam is shown on the map as being excluded from the WRA. This is potentially an area for walking track extension. I support highlighting the dark sky activities within the park. Dark Skies are becoming an increasingly rare commodity internationally	Comment:	Accepted Map park boundary line to be changed

Submission number	Name	Submission summary and it is most appropriate we should treasure what we have at WRA. Supports other actions	Officer comment Noted / not accepted	Officer recommendations No change to plan Accepted – change identified
		Support your itemised points A389, A391 and A392 (perhaps the astronomy display could also include the full range of nature as highlighted within the park (trees, birds, insects, fungi etc) Suggests GW needs to use higher resolution aerial maps.		
		RULES FOR USE AND DEVE	LOPMENT	
	GW officers	Suggested changes:	Comment:	Changes as proposed
		Page 186 pig hunting Northern Forest = Managed activity	Suggested changes to correct	
		Page 185, Rule 33. Fishing – eel, whitebait. Change to Prohibited (red shading) with an astericks across all parks . Asterisk note to say *except mana whenua customary harvest activities by permit.	omissions/ minor errors and ensure consistency with Parks, Forests and Reserves Bylaws 2016	
		Page 185, No 35. change to Prohibited for Baring Head and Parangarahu Lakes	Grazing added to Akatarawa because there is a small paddock at Karapoti Road end.	
		Page 190 Camping at Approved sites. Add h. Akatarawa additional sites investigated to support Akatarawa Traverse		
		Page 191 Dog Walking add to:		
		f. change to 'On a seasonal or periodic basis e.g. breeding season for birds, to facilitate restoration activities'		
		J. 'where toxins and traps are used intensively for pest management purposes'		
		k. 'where grazing activities present significant hazards e.g. toxins, agrichemicals. Also refer Stock grazing'.		
		Page 194. Replace all current text with:		

Submission	Name	Submission summary	Officer comment	Officer recommendations
number			Noted / not accepted	No change to plan
				Accepted – change identified
		To protect these vulnerable species, fishing whitebait and eel is not		
		permitted except mana whenua customary activities by permit. Refer Natural Resource Harvesting'		
		Page 194 the text amendment All public recreation access in these		
		areas is prohibited during forestry operational 'hours, in areas that are actively being harvested and along' trucking routes (park roads).		
		Page 195 Stock Grazing. Change Akatarawa to "Restricted". Point d. remove 'Greater Wellington carbon neutrality policies, carbon		
		accounting, offestting' retain other text		
		Page 196 Hunting, Pigs (unfulates) add East Harbour, Northern Forest		
		to 'Managed' and change to same category in #46, Page 186.		
		Page 196 Hunting (all other) – add 'and hunting pigs with firearms'.		
		Page 197 Park management purposes. Add 'f. Fallen firewood for park		
		ranger residence or park accommodation heating only. No removal		
		from the park except for mana whenua customary purposes. Public		
		harvesting is not permitted'.		
		Page 199 'Motorised recreation' – add 'Prohibited' row and move		
		Parangarahu Lakes and QEP into this category to be consistent with		
		Table 2. Add – 'Motorised recreation not permitted to protect fragile wetland and dune systems'		
		Page 199. Natural Resource Harvesting. Add 'Note: Permit not required		
		for harvesting from pa harakeke and other sites specifically planted		
		and managed by iwi for their customary purposes.'		
		ADDENDICES		
#55	APPENDICES		Comment	Accounted in part
#55	Tim Coles	Appendix 4. Heritage and landscapes of significance schedule - move Gollans Stream to correct section	Comment:	Accepted in part
		- Suggested new text from PCC District Plan P219 as reinforcement	Minor corrections identified through	New text in introduction to schedule:
			consultation process	Heritage New Zealand Pouhere
			PCC District Plan text not added. This	Taonga Act 2014 - 42(1): 'Unless an authority is granted under section 48,
			would require too much if other TA	damenty is granted under section 40,

Written submissions and officer recommendations

Submission number	Name	Submission summary	Officer comment Noted / not accepted	Officer recommendations No change to plan Accepted – change identified
			plan references are included for consistency. Other actions in the plan should address concerns about threats to the Battle Hill battle site.	56(1)(b), or 62 in respect of an archaeological site, no person may modify or destroy, or cause to be modified or destroyed, the whole or any part of that site if that person knows, or ought reasonably to have suspected, that the site is an archaeological site.'
		OTHER		
		WAIRARAPA		
#1	Max Stevens	Would like the GW owned Hiwinui forest block 10 minutes south of Martinborough to be accessible for public recreation activities, similar to existing parks with plantation forest and over time, restored in native vegetation. We believe that the Wairarapa deserves more commitment to regional parks from GWRC, and that such commitment is in the overall strategic, environmental, economic, biodiversity and community/recreational best interests of both GWRC and the Wairarapa District. We submit that the Hiwinui Block, in concert with the Aorangi Forest Park, could be an amazing recreational asset for our region, and that this concept deserves well-resourced and dedicated attention from the Greater Wellington Regional Council, with a plan and time frame to achieve phases of public involvement and access. We further submit that it is an imperative that we utilise our public assets to the best advantage of the community as a whole.	Comment: The plan accommodates land managed under both the LGA and Reserves Act, and is designed to accommodate additional parks as chapters with a consistent policy approach. Refer Policy 51P, Actions A52 and A53 and Outcomes 6.4.2 B. and 6.6.2 A. This can be investigated through strategic planning processes and resourcing identified through LTP and Annual Plan processes.	Accepted New action proposed (page 56): 'Investigate opportunities for public access to GW owned land for recreation and conservation purposes in the Wairarapa. Notes: Iwi, DOC, TA's, community groups'

This section identifies submissions where no change to the Plan is suggested because changes suggested are already addressed by the Plan, have been addressed in other submission responses, or officers suggest changes are not required for reasons noted.

Submissi	Name	Submission summary	Officer comment	Officer recommendations			
on		·	Noted / not accepted	No change to plan			
number				Accepted – change identified			
	NATURAL HERITAGE						
#232	Kathryn Hurr	I would like to see an emphasis on both indigenous and introduced plant species to parks, in the right situation. Section 6.2 signals a key shift in terms of broad-scale restoration of grazed areas which will visibly demonstrate good land care practice. I would make two further comments about this. Firstly, grazing helps preserve open spaces which are valued by people for views, vistas and recreation. eg. the views from the Belmont Bunkers would be lost if all grazing is replaced by bush, or the value of carbon-reduction is lost if replaced by petrol-powered mowers / weed-whackers.	Comment: The draft Plan allows for some grazing areas to continue to maintain open space areas if this is deemed as the most appropriate 'tool'. Open space areas can be maintained by mowing and other means.	No change to Plan			
#238	George Thompson	1) For Belmont Park: A clearer emphasis on the strategic timetable for habitant restoration - eg, that 90% of the Belmont Park be in natural cover within 15 years, and 95% of the Belmont catchment leading to Porirua Harbour. 2) A clear commitment to moving all the pine plantation area in Battle Hill Park to native cover, along with a timetable. 3) Putting better teeth in the Battle Hill commitment to 'Work to minimise potential downstream effects from forestry harvesting and neighbouring properties such as sediment to Porirua Harbour. The detail of 'Plant buffers with native species' needs to be given - the size of the buffers, and a commitment to starting the buffers by next winter. There is a need to put a major and clear effort into explicitly and effectively working with Porirua Council and Porirua Harbour stakeholder groups - the need for a joint plan with teeth. The Draft Parks Network Plan had only two mentions of the Harbour. There is no mention of or connection with the Pauatahanui Inlet Action Plan or the Porirua Harbour and Catchment Management Programme.	Comment: Restoration planning will be undertaken in conjunction with master planning and may be accelerated through Climate Change Action priorities. 21p c. says 'Restore areas with native vegetation when current forestry agreements expire'. Whaitua implementation programme work supports sediment reduction and planting of riparian margins	No change to Plan			

Submissi on number	Name	Submission summary There needs to be measurable targets for sedimentation and nutrient	Officer comment Noted / not accepted	Officer recommendations No change to plan Accepted – change identified
		rates in the streams leading from Regional Parks, eg, leading to a reduction of current levels to 10% of current within 10 years.		
#243	Julian Thompson	' I feel there should be an urgent timeline to transition away from livestock grazing and stop using top dressing and herbicides to allow natural revegetation to get started. I am concerned that the ambitious vision will get bogged down when it comes to actually implementing it. Long time locals, including myself, have noticed a gradual deterioration of the water quality in the streams entering the forest, and are really concerned with livestock in catchment streams and the chemical spraying on the farm, as well as the annual lack of access due to lambing etc. I see the transition away from livestock farming as a really enlightened move by the council and simply wish to encourage fast action to protect the streams and wetlands in particular. I would also love to see fast implementation of a revegetation corridor lining across the park from East (Pareraho) to west (Pauatahanui or thereabouts). It also makes sense to do some regular environmental monitoring so that the anecdotal experiences of locals (eg that we are finding it harder and harder to find freshwater crayfish, or native fish species) can be backed up on a more systematic, scientific basis. Finally I would like to add that you, the council, have some incredibly enthusiastic and active local support in Belmont. We love the park and have visionary ideas for its future along the lines of your proposed PNP. It takes a long time for native plants and animals to take over bare grass hillsides, so for us it will mean a lot if we can actually see real progress start as soon as possible.	Comment: The draft Plan identifies that grazing activities will be phased out. Master planning will determine restoration priorities. The current grazing licence in western Belmont Park expires on 31 January 2026	No change to draft Plan
#320	Ben Adams	The Pareraho Forest is an amazing pool of local collaboration, with incredible mahi being poured in by some very dedicated participants to weed, plant, pest control and observe and mitigate all other threats to this remarkable stretch of forest that has its own rich history including the NZ wars. I have taken a particular interest in the existence of the threatened Ngahere Gecko on our land, which has been more evident	Comment: Input to master planning to identify and realise local community aspirations and support work is an important part of plan implementation	No change to draft Plan

Submissi	Name	Submission summary	Officer comment	Officer recommendations
on			Noted / not accepted	No change to plan
number				Accepted – change identified
	Di di	following 2.5yrs of as much rodent control as we can muster. Following a community walkaround in Pareraho with two scientists specialising in lizards, I am really interested in ways that we can better support the park area to provide safe habitats for these incredibly elusive litmus indicators of native biodiversity. The little community of people who are working at their limit to support the Pareraho forest really need a tail wind of support from the Greater Wellington Council to make that area the incredible habitat for our retreating animals as it has become a sanctuary for our native regenerating flora. Enhanced pest control, lizard monitoring and safe houses, professional weed control programs to target pest plants like Asparagus Fern. And attention towards the sewerage threats that come with houses and farming land uphill/upriver. We really need help to bring the best our of local native area to what it can be for the community, and for the community of threatened lizards who have a tricky toe hold they are clinging to. Thanks!		
#261	Juan Diego Acevedo	I strongly support the phasing out of ALL grazing from parks land, the rate payer should not subsidise farming activities. We should be leading natural regeneration and enhancing local biodiversity (1/3 of land in the GWR should be untouched, native bush). The role of GWRC is to focus on conservation and recreation really. A stronger mandate to remove pests (including cats) from parks is required along with more opportunities for local communities to do more volunteering. I would love to see bilingual signage at all parks, showcasing the Te Reo Maori along with clear support for the local iwi to demonstrate the cultural significance of the area. I also suggest partnering with local artists to create focal points and "experiences" in our parks to encourage recreation.	Comment: A range of actions in the draft Plan support these topics	No change to draft Plan
#358	Dianne Strugnell	I support the visions for the parks as presented by Greater Wellington. I am in support of the notion that medium and large scale renewable energy should be a restricted activity in any of the parks, acknowledging that such projects are likely to have a high conservation and recreation impact for low benefit.	Comment: Input to master planning to identify and realise local community aspirations and support work is an important part of plan implementation	No change to draft Plan

Submissi	Name	Submission summary	Officer comment	Officer recommendations
on number			Noted / not accepted	No change to plan Accepted – change identified
numser		I am in partial support of the intent for Belmont Regional park to have some land use change to native vegetation restoration to support biodiversity, freshwater, recreation experience and help build ecosystem resilience. I know that how this is managed is intended to be part of further planning but I would urge that there is much more thought given to this including ensuring that this is not a rushed process. In the Te Awarua o Porirua WIP Recommendation 20, GW is encouraged to demonstrate best practice on Council land. There needs		recepted change identified
		to be a very carefully staged and managed "retreat" so that GW does demonstrate best practice!!		
#117	Department of Conservation	We look forward to the new insights gained from phasing out most livestock grazing activities to enable a concerted focus on restoring natural values - particularly wetland, freshwater and terrestrial habitat values. We support the policies and objectives relating to natural heritage to protect, restore and/or maintain healthy ecosystems. We particularly support actions to improve fish passage and other ecological connections, and to minimise the impacts on freshwater ecosystems and wetlands. Supports other plan goals and objectives. Notes overlap of work and that DOC administers the Waitangirua conservation covenants over sections of Belmont park and is working on transferring hunting permit administration for Parangarahu Lakes to Greater Wellington.	Collaborative work with DOC is ongoing	No change to draft Plan
		RECREATION EXPER	KIENCE	
		Public access		
#206	Wellington NZ, Wellington Regional Trails Framework	The Wellington Regional Trails Framework recognises that the Wellington Region has the potential to be a world-class trail destination for residents and visitors to explore the region via the strong mix of trail experiences on offer. The vision is Connecting our people with inspiring adventures and by 2025 aims to improve the acccess, communication and facilities to support the overall trail experience for walkers	Implementation of the Wellington Regionaal Trails Framework is supported via a range of policies and actions in the draft Plan. The development and enhancement of 'key	No change to draft Plan

Submissi	Name	Submission summary	Officer comment	Officer recommendations
on			Noted / not accepted	No change to plan
number				Accepted – change identified
		(including dog walkers), hikers, bikers & horse-riders to a world-class standard and market it as such.		
		Supporting an active community of partners, volunteers, supporters and users to drive success to significantly expand the trail product offer is a goal. Welcoming operators that offer packages of accommodation, transport, equipment, events, information and storytelling across a number of actitives can boost trail based economic development and employment, and showcase our other regional assets of nature, food, wine and services within easy reach of the capital to domestic and international visitors.		
#69, #86 #215, #216, #217, #229, #244, #263, #264 #270, #273, #339	Cameron Evans, Caitlin Carew, A Rocha, Belinda Bennett, Konny Reichert, Mia Bui, Erez, Lynne Jackett, Bill Stephenson, Fiona Beals, Tiffany Nguyen, Parke Englebretsen, John Lucinsky, Leona Wolpert & Jan Keinheins, Jeff Carter	Pro improving access It also doesn't seem appropriate that farming limits recreational access by the community, for example the closing of tracks for lambing for nearly three months of the year, and the dog ban in farmed areas. We welcome the draft Plan proposals to remove access restrictions to farmed areas of the Park. This will allow year-round access to the skyline Puke Ariki trail and the historic Kilmister track, and recreation with dogs on upper Hill Road. Want trail connections for walkers and cyclists between all Regional Parks as hinted at in A139 The parks are public recreation land. Improving access, making experiences enjoyable, involving communities and ensuring recreation and conservation go hand in hand should be the focus of the parks plan. I would like to see for example a plan to retire Belmont regional as a farm, a change so that Belmont can be accessed all year round access not closed for lambing, more information about the history and cultural significance of the area and more conservation, regeneration happening. I find myself particularly frustrated that I cannot access all of Belmont regional park at the moment due to lambing and that stock can access	Comment: Opening the currently closed areas of parks is core to realising public health and recreation benefits and equity of access concerns. Actions to improve access is addressed in range of policies, actions and rules in the draft Plan. In particular refer Rules page 195 for stock grazing not taking priority over public access, and overarching actions associated with Objective 6 (labelled as 5), page 49. Dog walking on or off-lead is determined on a park by park basis	No change to draft Plan

Submissi	Name	Submission summary	Officer comment	Officer recommendations
on			Noted / not accepted	No change to plan
number				Accepted – change identified
		longer term plans are put in place to either reduce or eliminate farming on the park. 'the general principles of access, recreation, conservation apply to all parks		
		Parks and ranges should be developed with the perception of making them natural "highways" between suburbs and cities. By that we encourage the people to utilize them more and by that increasing their physical and mental health.		
		I would like to see dedicated walking tracks, identified wide shared tracks and mountain only tracks. GRWC does need to consider that people with disabilities and families with young children have just as much a right to the outdoors as cyclists.		
		It would be good to see more tracks allowing dogs on leads		
		Lift the ban on dogs (still agree that dog must be on lead at all time on walking trail) and allow vehicle access to the top of Hill Road so young families and others can enjoy the trails, history and views on the ridgetops.		
		We are just worried that there might be too much car access and it will be dangerous to be walking with our children if there a lot of traffic seeking the outdoors? We would love to have access into the Belmont Park with our dog.		
		I support this plan as Wellington region should aim to continue to expand walking and cycling tracks at every opportunity		
#188,	Amie	Against changing access / facilities	Comment:	No change to draft Plan
#221,	Lightbourne,	I prefer parks to be as natural and as little reminder of humans as	Private motor vehicle access is actively	
#245,	Name redacted,	possible (too much signage).	managed in parks and allowed where it is	
#258,	Thomas Davies,	From what I can work out, the plan includes the suggestion to make	deemed to facilitate use. Vehicle access in	
#330,	Mike Duoba,	Belmont Regional Park more accessible, including through more access	some parks is restricted to events and permits.	
#370	Beth McCraw,	for motor vehicles. I am against that, particularly for the access via Hill Road. Planting trees as climate change measure feel like a cosmetic		

Submissi on number	Name Deborah Jane Whittington	gesture if at the same time motor vehicles are encouraged (batteries are not environmentally friendly either). Walking, horse riding and pedal biking are environmentally friendly options and should be given preferred consideration. A rapid phasing out of all motorised activities in favour of less conflicting walking, biking and horse riding. This is the only sensible course of action to reduce emissions and reduce damage to park tracks and environment. I strongly oppose action A40 to open the park further to vehicles, and in particular to open daylight hour vehicle access to the top car park, Hill Road, Belmont. The whole point of protecting natural areas is NOT to then litter them with "permanent structures" and picnic tables!	Officer comment Noted / not accepted The Hill road access change is identified as an option to explore, which may be as trial. This is an under visited part of the park and the bunkers are an important heritage and landscape feature for Wellington	Officer recommendations No change to plan Accepted – change identified
		Walking / Mountain	biking	
#111	Brenda Johnston	Walking and tramping groups left out of stakeholder lists Likes the idea of the Akatarawa and Pakuratahi park enhancements but concerned about pathogens Supports grazing ceasing but concerned restoration won't be fast enough. Should be more effort to control ungulates and weeds	Comment: Noted and addressed in response to other submissions and proposed new text.	No change to draft Plan
#112	Steven Church	New trail proposals need to consider maintenance requirements and suggests some rationalisation of other tracks. Supports overall directions and phasing out grazing, except Battle Hill for children to see farm animals	Comment: View maintenance is considered Renaming with re reo names is proposed	No change to draft Plan

Submissi	Name	Submission summary	Officer comment	Officer recommendations
on			Noted / not accepted	No change to plan
number				Accepted – change identified
		Suggests regeneration needs to consider view maintenance on hill tops		
		and ridgelines		
		Suggests park cottages could be rented to return income		
		See traffic pressures in Stratton St at the MTB hub and has reservations		
		about some trail proposals . Would like to see Belmont Trig renamed.		
#116	Allan & Glennis	Supports track lookout vegetation maintenance and suggests they	Comment:	No change to draft Plan
	Sheppard	should be shown on park maps.	Track maintenance suggestions will be passed	
		Suggests:	on to the track maintenance team.	
		that use of weed-eaters is restricted to specific weeds and not used to	on to the track maintenance team.	
		remove all vegetation. This should also result in a reduction of direct	Bridge replacement is planned at Kaitoke along	
		and indirect costs. That the people employed (or their supervisors) have	with revision of access/ parking.	
		an appreciation of what species are likely to be present and how to	An action for master planning in Pakuratahi has	
		avoid them. That the frequency of this level of track clearing be reduced	been added, acknowledging car parking and	
		to 2-yearlywith the growth of surrounding bush and the closing of	facility review needs identified by submitters.	
		the canopy, some of these species will cease to exist in this area and	racinty review fleeds identified by submitters.	
		also reduce the need to weed-eat the track.		
		That vehicle access at Pakuratahi Forks, Kaitoke is revised and that the		
		bridge should be replaced.		
		That the Te Marua area is improved to make it more attractive to users		
		Pakurtatahi – suggests additional parking and supports other proposals		
		Camping/ overnight	stays	
#20	Kaumatua	Support more overnight stay options for longer trails. We believe there	Comment:	No change to draft Plan
	Tramping Club	is significant opportunity for multi-day walking experiences either using	A range of adaptive reuses of park buildings is	
		camping/huts on public land and for fostering the use of private	proposed as grazing activities are phased out,	
		accommodation.	1	
			to be explored through master planning	
			processes in liaison with iwi partners, stakeholders and broader community.	
			stakenoluers and broader community.	
		Dog walking		

Submissi on number	Name	Submission summary	Officer comment Noted / not accepted	Officer recommendations No change to plan Accepted – change identified
#211, #213	Ailsa, Edward Montague	It does not miss so much as does not say anything about access for animals as I do not want there to be less access as Wellington has some of the best access for dog walking and this should not change. Dogs under control and droppings removed. No need for full leashed at all times	Comment: Dog on and off leash areas are defined on a park by park basis. More access, rather than less is proposed in the Plan as per Rules.	No change to draft Plan
#335	Ellen Blake	Dogs should be prohibited from many areas, they are a menace to people and wildlife and detract from the outdoor experience.	Comment: There are dog free areas within most parks and all of Battle Hill	No change to draft Plan
		Motorised recreat	ion	
#67	lan Hutchings, Cross Country Vehicle Club Wellington	Suggests: - More 4WD access to other parks such as Baring Head, QEP, Wainuiomata and Pakuratahi - CCVC submits that the first four areas above should have 4WD recreation activity classified as Managed (instead of Restricted). Whilst there may be theoretical opportunities for 4WD activity in these areas under the Managed classification, every discussion with Officers (which is required/ encouraged) has indicated that even with a costly AEE being prepared and submitted, approval is unlikely.	via the Events programme and is identified as category B and 'Managed' in the draft Plan.	No change to draft Plan
		CULTURAL HERITAGE FEATURES	S AND LANDSCAPE	
94	Andrew Fuller	- Supports dark sky preservation, in particular at Wainuiomata Whilst lighting has undeniable benefits and a key role in today's modern society, including areas such as parks and reserves, if not controlled and used only when and where required, it becomes a nuisance and pollutant. I support initiatives that apply guidance from the International Dark Sky Association covering aspects of light colour, shielding of light sources, using lighting only when and where needed. Applying the IDA initiatives		No change to draft Plan

Submissi on number	Name	Submission summary	Officer comment Noted / not accepted	Officer recommendations No change to plan Accepted – change identified
		can have cost benefits, while also improving the economy and the environment in the Greater Wellington area with minimal outlay.		
#60 #145, #156, #260, #268, #305, #310, #357, #370	Brent Cuttance (grazing licence holder Baring Head), Peter Harvey, Jaime, Jenni Walsh, Rachel Jones, Delia Tamsen, Nicola Swain, Jill Kennedy, Deborah Jane Whittington	Do not support land use change/ restoration Sheep and young cattle should be allowed to graze as they complement each other. If wet areas require a higher level of protection then alternative stock water will need to be considered. We do not restrict the public whatsoever on Baring Head all year round Rabbit control is also needed expecially on the lower sand country. Fire threat, passive surveillance from grazing licence holder periodic presence. Where we have farmed land in the parks this should be preserved as part of the Kiwi way and allows children to see well run farms and animals in their natural environment By grazing and farming the regional parks it maintains the integrity of the park. Greater Wellington should be more concerned with urban waterways and urban pollution I am very much opposed to the proposal to stop farming Belmont Regional Park. The farm is extremely well run by the current license holders and should farming cease the park will be overgrown with long grass. Horse riding on the paddocks would be very dangerous as there would undoubtedly be a proliferation of rabbits and the resulting rabbit holes (unseen in the long grass) which would break a horse's leg should they step in one.	change emissions reduction. The National Environmental Standard for freshwater and other policies require protection of freshwater such as wetlands and streams. Stock grazing activities at Baring Head	No change to draft Plan
#108	Craig Cottrill, Fire and Emergency NZ	We notice that the plan contains some key changes in pastoral land management policies, processes and practices, we submit that Greater Wellington's Senior Rangers contact FENZ's Principal Rural Fire Officer when these changes are in the actually planning process so that the implications on wildfire risk can be assessed and mitigation measures can be implemented to lessen the impacts of these policies, processes and practices. FENZ will most likely suggest that environmental enhancements, in higher risk zones, include low flammability species and that defensible spaces are created around structures and other	Comments: Proposed fire response plans are expected to be developed in liaison with key stakeholders such as Fire and Emergency NZ	No change to draft Plan

Submissi on number	Name	Submission summary valuable infrastructure and that access for response assets is maintained along with access too and availably of sufficient water	Officer comment Noted / not accepted	Officer recommendations No change to plan Accepted – change identified
		supplies. In some zones we may suggest that grasses are maintained via mowing or grazing to reduce the risk of unintended or other ignitions		
#157, #201	Andrea McDonald, Stace	Protection for future urban growth. My concern if the bush takes over the grassland the views will become limited. Wants views maintained. Plan should relate to history and what was in the past.	Comment: Maintenance of views is identified in the draft Plan	No change to draft Plan
#231	Charlie Morgan Hopkins	I think that with the current housing environment that future pressure will come on council to surrender and rezone parks lands to be used for urban development, and I think that the current plan does not provide sufficient guidance with either way regardless of the outcome. If the council does hold a position on this matter, I think that could be made more explicit in the final version of the plan to provide more guidance to decision makers. I think that on page 184 table 2 row 3 (private vehicle access) that every and all parks should be trigger at least the 'managed' activity status, as a default position and that high value biodiversity parks like Akatarawa should be restricted or prohibited. There should be no park in which private vehicle access is 'allowed'. These spaces are taonga and I see so much damage done by motor vehicles. I do believe that have a right to access green space and I want to be inclusive of all persons but do also believe that right does not extend to the use of the parks for motorised access.	Belmont park are referenced in this report. Private vehicle access (page 184) includes primary park roads open to the public daily. Most other areas of parks are closed to private vehicles or require an access permit.	No change to draft Plan
#298	Jemma	Encouraging community involvement from all accessibility point including those with a physical and intellectual disability. also making the parks more engaging with art, sculpture trails for families. I think the move for bilingual signage, new park name etc is a fantastic move. Supporting local lwi and mana whenua visibility in parks is so important. Allowing more businesses to sponsor conservation projects	Comment: Access improvments are a core direction and the subject of many actions in the draft Plan.	No change to draft Plan

Submissi on number	Name	Submission summary	Officer comment Noted / not accepted	Officer recommendations No change to plan Accepted – change identified
		within the parks would be great. with this allowing more of the community and volunteers to contribute toward enhancing the parks		
		Phasing out private grazing activities is a great move, opening up 2000Ha of land that us the public are paying for but used for private profit use.		
#301	Melody	Love the move toward phasing out of private grazing, the use of Te Reo	Comment:	No change to draft Plan
	Wehipeihana	Maori in signage and a thorough public consultation process before land is sold. Hunting in parks should definitely be culled.	Noted, these are key directions.	
		Great to see more community opportunities for volunteers to pitch in and help enhance the parks too. Some great stuff in here!		
#322	Nicholas Beynon	More needs to be done to identify what cultural heritage assets actually exist within GWRC regional parks. To be able to promote and protect heritage assets one must know where they are. Some examples exist within the Kaitoke, Belmont and East Harbour regional parks which are not known enough to be protected. Other sites of importance exist in the East Harbour regional park northern forest such as Tramways, historic tracks over to Wainuiomata and an historic 19th homestead among other sites, these need to be better protected and identified.	Comment: Noted, there are various actions in the plan to support historic and cultural heritage. Thank you for your offer of assistance re Kaitoke park heritage assets.	No change to draft Plan
		Kaitoke regional park has numerous histories relating to the maymorn estates railway from 1913, Benge family occupation in the 19th century, the Upper Hutt pony club is not aware of the damage they are doing to an archaeological site for example. The sites here need to be better identified. As things have changed since the last heritage survey in 2005. Appendix 4 lists this as "significant heritage site Te Marua" however nothing has been done to protect the site which is used by the Upper Hutt pony club.		
		59p-60p. Rangers and contractors should be given a guide on what to look for in the event work is being done in an area of high archaeological potential. (Both european and maori archaeology).		

Submissi on number	Name	Submission summary Someone at GWRC is welcome to contact me about my knowledge of heritage resources in the parks and I'm happy to provide information about how to identify and protect these sites.	Officer comment Noted / not accepted	Officer recommendations No change to plan Accepted – change identified
#69,	Cameron Evans	Land disposal / acqui	Sition Comment:	No change to draft Plan
#261, #301, #77, Also refer PCC submissi on #62, #86, #92	(Belmont Ratepayers Improvement Association), Juan Diego Acevedo, Melody Wehipeihana, Daniel Jones (Korokoro Environmental Group), Caitlin Carew, Jamie Stewart, Friends of Belmont,	through this consultation community groups do have views and ideas that should be considered before a decision is made. We recommend that this matter be deliberated on as part of the master planning process and the decision be made in light of the outcome of that deliberation. I conversely strongly opposed the sale of ANY rate-payer owned land or assets without a thorough public consultation. It is extremely unlikely that council would be able to buy land back and short term budgetary	Draft Plan policies identify that investigation encompassing public consultation is required before land disposal processes begin. The proposed disposal process in Belmont park is a separate matter for Council consideration.	

Name	Submission summary	Officer comment	Officer recommendations
		Noted / not accepted	No change to plan
			Accepted – change identified
	300 Hill Rd Earlier this year I was disappointed to hear the council was proposing to sell off the former shearer's quarters at 300 Hill Rd, along with two hectares of park land. The timing was really inappropriate, given the community had not yet been consulted on the future of the park. The opportunities presented by the house and land need to viewed alongside future uses of the park, so it was right that the proposal was temporarily shelved.		
	If farming is phased out and recreation, education, and nature restoration are prioritised, this opens up new possibilities for the building, or a new structure in its place. For example, a classroom similar to the Woolshed in Stratton St, a shelter with interpretation panels, a plant nursery and hub for restoration activities, a bike washing / repair facility, or bookable overnight accomodation. The possibilities are endless, and I encourage the council to explore these options with the community.		
	Waihora Crescent and Hill Road. Overnighting possibilities will be identified and with greater use comes greater opportunity for storytelling and appreciation of the historic heritage.		
	The Friends request that decisions on the future of former farm houses and surrounding land at Waihora Crescent and Hill Road be made following master planning, a process where the community can collaboratively consider possible adaptive reuses and the values of the reserve land they occupy. This is consistent with A159 and A160, and the All Park Goal of "The Way We Work". A presumption of protection in perpetuity for reserve land sets a high bar for the process and substance of disposals.		
•		NERSHIPS	
Lauran M. Davi	Make a making through the advance of the through the control of th	Nicked all consequences	No all an and the duraft Diag
Lance w Barker	Maori signage, names, history plackards etc to engage public.	Noted, these are key directions	No change to draft Plan
	Lance W Barker	300 Hill Rd Earlier this year I was disappointed to hear the council was proposing to sell off the former shearer's quarters at 300 Hill Rd, along with two hectares of park land. The timing was really inappropriate, given the community had not yet been consulted on the future of the park. The opportunities presented by the house and land need to viewed alongside future uses of the park, so it was right that the proposal was temporarily shelved. If farming is phased out and recreation, education, and nature restoration are prioritised, this opens up new possibilities for the building, or a new structure in its place. For example, a classroom similar to the Woolshed in Stratton St, a shelter with interpretation panels, a plant nursery and hub for restoration activities, a bike washing / repair facility, or bookable overnight accomodation. The possibilities are endless, and I encourage the council to explore these options with the community. Waihora Crescent and Hill Road. Overnighting possibilities will be identified and with greater use comes greater opportunity for storytelling and appreciation of the historic heritage. The Friends request that decisions on the future of former farm houses and surrounding land at Waihora Crescent and Hill Road be made following master planning, a process where the community can collaboratively consider possible adaptive reuses and the values of the reserve land they occupy. This is consistent with A159 and A160, and the All Park Goal of "The Way We Work". A presumption of protection in perpetuity for reserve land sets a high bar for the process and substance of disposals. MANA WHENUA PART	300 Hill Rd Earlier this year I was disappointed to hear the council was proposing to sell off the former shearer's quarters at 300 Hill Rd, along with two hectares of park land. The timing was really inappropriate, given the community had not yet been consulted on the future of the park. The opportunities presented by the house and land need to viewed alongside future uses of the park, so it was right that the proposal was temporarily shelved. If farming is phased out and recreation, education, and nature restoration are prioritised, this opens up new possibilities for the building, or a new structure in its place. For example, a classroom similar to the Woolshed in Stratton St, a shelter with interpretation panels, a plant nursery and hub for restoration activities, a bike washing / repair facility, or bookable overnight accomodation. The possibilities are endless, and I encourage the council to explore these options with the community. Waihora Crescent and Hill Road. Overnighting possibilities will be identified and with greater use comes greater opportunity for story-telling and appreciation of the historic heritage. The Friends request that decisions on the future of former farm houses and surrounding land at Waihora Crescent and Hill Road be made following moster planning, a process where the community can collaboratively consider possible adaptive reuses and the values of the reserve land they occupy. This is consistent with A159 and A160, and the AII Park Goal of "The Way We Work". A presumption of protection in perpetuity for reserve land sets a high bar for the process and substance of disposals. MANA WHENUA PARTNERSHIPS Lance W Barker With a multicultural background to the region incorporation of Te Reo Noted, these are key directions

Submissi on number	Name	Submission summary	Officer comment Noted / not accepted	Officer recommendations No change to plan Accepted – change identified
#375	Name redacted	GWRC should work with mana whenua to restore significant sites	Noted, this is ongoing	Noted
#379	Barbara McKenzie	The GWRC horrible policy of hybridising the English language is offensive and especially demanding for those whose native language is neither English nor Maori. As far as I'm aware, GWRC has no mandate for this policy. Thought should be given to producing properly bilingual documentation, and treating ALL languages with respect.	Comment: Submitter has asked to speak to this at Hearing.	Noted
		THE WAY WE WO	ORK	
		General feedback on this goal is reflected in other submissions and overall support for collaborative working.	Comments in other sections	
		CLIMATE CHANGE & SUS	TAINABILITY	
#51	Eraena Catsburg	I have been concerned about climate changeWith climate change upon us there is no more time to waste. You and I (We) are all responsible. I would ask that; All GWRC departments associated with the 'Parks Network' work coherently and constructively in step with a general policy for climate action to: 1. Recognise, restore and enhancing NZ's unique and natural environments, 2. Encourage the increase in NZ flora and fauna to improve our natural biodiversity., 3. Create well connected, scientifically viable corridors for natural migration for our Fauna and Flora, 4. Create well connected, scientifically viable corridors to improve our water quality and the natural biodiversity in our waterways, 5. Recognise all habitat types and ensure a diverse range of habitat types is well represented, (Wetlands are currently poorly represented but are critically important carbon sinks.), 6. I would like to see all our wetlands in the parks network protected and restored. 7. I would like to see an effective policy for pest control in line with the national directive to 8. I would also like to see an effective control policy for introduced flora. 9. I would like to see well separated, designated and designed areas for walking, mountain biking and any non destructive park activities. 0. I	Comment: Climate change action is a key Greater Wellington priority and supported by the draft Plan. Separation of trails for each user group does not support other objectives	No change to draft Plan

Submissi on number	Name	Submission summary	Officer comment Noted / not accepted	Officer recommendations No change to plan Accepted – change identified
		would like to see the fast and total phasing out of farming and grazing in parks and reserves		
#124	Loubserd	Whist rates are paid by the general public, I believe that the public need to pay for ecosystem services (PES) to conserve strategic ecosystem services. Water towers and underground water resources are critical during drought or El Niño climate cycles. Carbon farming is another important environmental resource that needs regulation. Capture of rain water is vital to all recreational facilities as well as households. There needs to be an overarching management plan that addresses the disconnect between land and seascape management and associated	Draft plan directions support improvements in ecosystem services across the park network	No change to draft Plan
		changes in land use. In addition, there needs to be a thorough investigation as to the socio-economic and environmental drivers that affect land-sea planning which is highly interdisciplinary and thus makes the development of effective plans a challenge for small teams of managers and decision makers.		
#190	Arthur	How you are going to engage with the community around contentious issues such as climate change. Many governments such as Victoria in Australia are moving towards a requirement for deliberative engagement, and this would be an important commitment to make.	Comment: Addressed through broader GW climate change policies and initiatives	No change to draft Plan
#286	Kena Duigan	I think that it could include some emphasis on the social and economic benefits of this mahi too. Including social procurement in the management of the plan (I will also send through some other info on this from a group of us interested in this issue in Porirua East)	Comment: Master planning processes are expected to provide opportunities for social procurement and support localism.	No change to draft Plan
#40	Pascale Michel	The word partnership should only be used with reference to mana whenua Suggests conservation work is not a recreation activity. Does not support large signs in natural landscapes Disagrees that the construction of the Kārearea Track in East Harbour was an improvement. Suggests: Building the Regional Council's response to climate change through minimizing emissions needs to also include the way Parks is currently	Comment: Parks operational work is subject to carbon emission reduction and sustainability actions which will result in changes in future	No change to draft Plan

Submissi	Name	Submission summary	Officer comment	Officer recommendations
on		,	Noted / not accepted	No change to plan
number			, ,	Accepted – change identified
		building and maintaining the track system throughout the region. Revisiting track standards and limiting use of heavy machinery and helicopters would 1) reduce the impact of recreational work on the natural environment, 2) reduce carbon emission and 3) reduce unnecessary costs. Belmont: - Regenerative farming practices so GW can 'walk the talk' - Plan should include access and revegetation opportunities on the Maunga behind the Mararoa marae, Warspite ave. This Maunga is often visited as part of marae stays and customs. East Harbour: - Does not support change to the Bait line track but does support		
		reinstating connections across Gollans and Cameron's vallyes		
		PARK SPECIFIC SUBM AKATARAWA		
#22	Karl	Supports A117 thinks old tramways etc could be made rideable for	Comment:	No change to draft Plan
	Palamountain	mtb/emtb. Akatarawa Traverse sounds fantastic, why use such boring trails. Maybe some historic tramways would be more appropriate to be used. I would love to help on such a project, as I have walked a lot of the tracks and tramways. All Key destinations are a great idea, including some stands of exotic trees and KNE's. They would make a great lunch stops or places to visit. Wainui stream track reinstatement is a complete disaster — believes this track is on paper road alignment and track closure could be challenged legally, need better signage. A better way of pest control than 1080 should be found, opposed to "mainland island" in Akatarawa, Akatarawa forest - the overly green direction gets carried away, many wetlands recover quickly from any activity regardless of impact, therefore lessening their significance.	Final route of the Traverse to be determined in liaison with range of different clubs	
#97	Grant Purdie (NZ Four Wheel	The draft plan took quite some reading, it is impressively comprehensive and complete. There is no doubt that it will successfully	Comment:	No change to draft Plan

Submissi on number	Name	Submission summary	Officer comment Noted / not accepted	Officer recommendations No change to plan Accepted – change identified
	Drive Association)	serve as a solid foundation for the use and management of Wellington's regional parks. Suggest Akatarawa Traverse route is separated from vehicles for walkers and cyclists e.g. parallel route. Concerned about AEE for motorised recreation Category B but suggest that: submit that: The AEE process allow for a short-form option for low-impact, short duration, one-off events. GW provide templates or exemplars for full-form and short-form AEEs. The requirements are clarified for allowing our members to contribute when utilising their 4wd vehicles as part of GW-organised events. The above points be reflected in the Parks Network Plan.		
#219	Malcolm Dyer	The long-distance tracks are a great idea and I think will be greatly used. I'm encouraged to see what appears to be a link between Battle Hill and Whareroa Farm, presumably going over Mt Wainui. It might be mentioned but there is need for protecting areas of the Akatarawa Forest from motorised use: it is noticeable that since the closure of access via Campbell's Mill Road to the forest (and the associated forestry) there has been a significant increase in motorised access to tracks around Titi and the end of Perham's Road. This has caused significant erosion of tracks and is not sustainable in the longer term. It has degraded the area for walking and running. The forest is large enough for all groups to co-exist but some improved methods of segregating tracks would help sustainability. It is a pity when a running / mountain bike track is 'found' by moto-cross and gets significantly eroded.	Track maintenance and management of different user groups is ongoing work	No change to draft Plan
#254, #255, #256, #257	Neil MacDonald, Fred Zinsli, Dave McKennie, Paul Dyson	' support of the submission made by Capital Quad and ATV Club on 23rd September. The submission below is my personal submission, but is a summary of that submission on 23rd September. I am contesting the requirement to complete an ARAC assessment course before being granted certain park privileges. I feel that the required ARAC courses are not appropriate for park users other than those in 4x4 vehicles. For	Comment: Noted as below Capital Quad's safety concerns are currently being addressed by Parks Department officers.	No change to draft Plan

Submissi	Name	Submission summary	Officer comment	Officer recommendations
on			Noted / not accepted	No change to plan
number				Accepted – change identified
		example, it is impractical and unsafe for motorcyclists and ATV riders to carry a chainsaw into Akatarawa Forest, therefore a requirement to complete a chain saw certification with ARAC as part of a personal suitability assessment is unwarranted. In addition, I find the ARAC assessment too infrequently run (once every 3 years), too 4x4 focused, and too difficult to arrange with ARAC to be befitting for most park users. Therefore, I submit that the ARAC assessment should be replaced or revoked. I am also in favour of an additional, publicly accessible exit on the Upper Hutt side of Akatarawa Forest. In the interest of safety, I support an additional exit using one of the several existing access points, or the creation of an alternative route.	detailed trail map supporting safety access.	
#110	Peter Gernert	We want to see the draft give more attention and weight to the vital importance of this HERITAGE ASSET to our activities and an acknowledgement of the value to society that this venue provides, along with a commitment to ongoing preservation of the area for motorised recreation into the future. Does not supports the "Akatarawa Traverse Track". I can foresee some of my mountain biking and walking peers impinging on motorised recreational activities by claiming proprietorial rights through preference and perceived superiority over trail riders and four wheel drive enthusiasts, causing possible confrontation and thus compromising the activities of my motorised recreational peers. It's my belief that GWRC grossly underestimates the broader passion, numbers and influence of the motorised recreational fraternity in the community.	Comment: The draft Plan identifies actions to support heritage interpretation and asset protection	No change to draft Plan
		BATTLE HILL		
99	Suz Bassett (Battle Hill Eventing)	BHEI greatly appreciates the use of the grounds and facilities at Battle Hill, and would like to specifically acknowledge the ongoing support and assistance of the Battle Hill Rangers, and park and council staff. They have always been professional, available and willing to help, and we are very keen to see this relationship continue.		No change to draft Plan

Submissi	Name	Submission summary	Officer comment	Officer recommendations
on			Noted / not accepted	No change to plan
number				Accepted – change identified
		We are extremely pleased to see equestrian activities listed as a core	riders) during lambing season, including the	
		value for Battle Hill, and the opportunity to further develop equestrian	route to Puketiro Forest and campground	
		activities identified. One particular area we would like the opportunity	circuit.	
		to further develop is the cross country course, including the		
		addition/improvement of the cross country fences. The cross country		
		course at Battle Hill is the closest one to Wellington and Hutt Cities, and		
		is a highly valued asset for the region's equestrian community.		
		We acknowledge that the park is a working farm, and we appreciate		
		the opportunity for riders to continue to use the park for hacking out		
		during lambing season, and are keen for this arrangement to continue.		
		BHEI also supports the 'no dogs' policy for organised events at the park,		
		due to the risks of frightening horses and possible injury to horses or		
		riders.		
#390	Eric Cairns,	Submitting in support of exotic tree planting at Battle Hill Farm Park.	Comment:	No change to draft Plan
	Wellington Farm	In general support <i>initiatives to increase native biodiversity but this</i>	The draft plan allows for some exotic plantings	
	Forestry	should not detract from enhancing and protecting our exotic	in locations such as Battle Hill homestead area	
	Association &	biodiversity in appropriate areas. Whaitua and Sediment Issues:	in locations such as battle fill homestead area	
	Oak Action	The Te Awarua-o-Porirua Whaitua Implementation Programme		
	Group	highlights issues such as sedimentation in the harbours and		
		recommends Greater Wellington to demonstrate best practise land		
		management at their parks, including Battle Hill. No doubt this will		
		include riparian planting and wetland restoration. It might include		
		demonstrations of best practise with plantation forestry, an		
		increasingly topical example for best use of non-arable farmland.		
		Suggests effects can be managed, climate change benefits from		
		plantation forestry and oaks as an amenity species at Battle Hill		
		BELMONT		
#2F	Cathanina	It is come incompany to began the cook after on to detail force of the	Commont	No shows to due to Diese
#25	Catharina and	It is very important to keep the web-site up to date. Some of the	Comment:	No change to draft Plan
	Andrew Fisher	information on it is very dated and dangerous. Signage needs to be	The draft Plan identifies maintenance of views.	
		improved, both in quality of presentation of information and in	Domestic cat control is a TA responsibility but	
		positioning of signs in relevant places.	<u> </u>	

Submissi	Name	Submission summary	Officer comment	Officer recommendations
on		·	Noted / not accepted	No change to plan
number				Accepted – change identified
		Agree that steeper slopes and sensitive areas should be revegetated in all Regional Parks, but do leave some open farmed areas Removing unused fencing and gates to improve ease of access and support natural open landscapes amenity is a great idea. Organised events are part of what people today seem to really like to participate in and they bring a lot of people into our parks. However they do have a greater impact on our parks and the neighbouring areas to our parks. All applications for events need to cover impacts on the whole surrounding community, not just the parks.	GW does have a role in educating about the impacts of them on native wildlife.	
		Communicate with neighbours - don't let major changes be surprises. Work with neighbours - most are willing to work with reasonable partners to better the environment.		
		As well as considering whether cats are affected by pest animal management activities, active discussion and actions need to be taken to ensure that cats (domestic, stray and wild) are NOT affecting the fauna of our parks.		
		Disagrees with horse riding permit but agreed with better access system.		
#31	Janet Tyson, The Friends of Maara Roa Inc.	We are generally very impressed with the draft plan and the work that has gone into preparing it. We approve the general direction of the Parks Network Plan. We have three areas of concern: conflicting uses, fire, and open space vs planting. Suggest: Need to balance walking vs cycling to avoid conflicts and be consulted about trails Places for quiet reflection required and maintain open space and hilltop views Weed and fire threat management measures required such as 'green firebreaks' They look forward to master planning and include their 2018 suggestions.	Comment: 2018 suggestions will be valuable considerations for master planning. The Friends are a key stakeholder in ongoing planning processes and restoration work.	No change to draft Plan

Submissi on number	Name	Submission summary	Officer comment Noted / not accepted	Officer recommendations No change to plan Accepted – change identified
#36	Jennifer Mason	Opposed to proposed track G4 near Korokoro Dam (Action 188) because it 'passes through one of the few stands of tall forest in the park' Digging kilometres of track through native bush in the Korokoro Valley is described as an 'enhancement' when obviously there will be considerable damage to flora and ecosystems. Damaged also would be the feeling of wildness and remoteness which is one of the most attractive aspects of the park.	Comment: All new track developments will be subject to AEE processes	No change to draft Plan
		The plan has ambitious goals to reforest large areas of the park. Missing is any plan to care for the forests that already exist, to assess them and to protect special places from developments The tracks described on pages 106 and 111 should not be constructed without first being subjected to the Master Planning process		
#38	Jenn Gilbert	We agree that there should be more access at the top of hill road. We agree with using the farm house for public uses, and access by car so families can explore the area. We support the idea of a track from Kelson to the park. We would love to see the health of the streams prioritised. It has so much potential as a great public water/recreation area and we would love to be able to swim in the water holes and see more fish life. We are keen to see the council work more with the Pareraho trust. The trust is full of keen people with skills and vision, ready to give things a go. Such a partnership will have amazing outcomes	Comment: Improving access to enable more people to visit parks is a core direction of the Plan. Exploring adaptive reuses of park buildings in liaison with community is a key part of master planning process. Council sewer pipe concern – this is out of scope of the parks plan	No change to draft Plan
#39	Kerry Kilmister, Greater Wellington grazing concessionaire Farm Manager	 Disagrees that the park is underutilised and that Hill Road access should change Park visitors view shearing in the woolshed Students visit the park particularly for agricultural learning The streams and wet land areas are also in processes of being fenced off so that cattle are unable to access them with main streams being fenced off and retired. Dams are being built for alternative stock water access. 	Comment: It is acknowledged that some park visitors enjoy seeing animals. The draft Plan allows for grazing activities to be undertaken where benefits for conservation or recreation can be demonstrated and impacts minimised. This includes maintaining some open space areas.	No change to draft Plan

Submissi	Name	Submission summary	Officer comment Noted / not accepted	Officer recommendations
on number			Noted / not accepted	No change to plan Accepted – change identified
			However, Greater Wellington has signalled its intention to act on climate change, biodiversity restoration and improving people's experience of parks including public access. Improving freshwater quality is a national policy direction.	
			The RA allows for grazing activities if the land is not required for recreation or conservation purposes. Public feedback indicates a high level of support for better recreation access and restoration of ecosystem services including biodiversity, freshwater quality and landscape amenity.	
#42	Lorena Crombie, Belmont grazing concessionaire farm manager	Supports ongoing stock grazing activities for various reasons including: # I believe our forefathers would be heartbroken to think that all their hard-work, sweat & tears spent cleaning and clearing the hills, was fruitless and could mean so little to those here today.	As above	No change to draft Plan
#66	John Simes	Supports of a range of proposals including: Public access improvements, restoration work, community collaboration. The planned return of the grazed land to a natural environment by retiring grazing is inspirational. Now is the time to further retrieve what in some cases should have never been cleared. The possibility of the development of a more significant public entrance to the park than currently exists anywhere, presents itself at Waihora Crescent. Waitangirua Farm is graced with more gentle ground and a wider vista than the other park entrances and this space presents the Porirua City and the park with a blank page on which to really make a mark for the generations to come. The prospect of improved access to the park from Kelson, both Major Drive (2 places) and I trust, Waipounamu Road is to be applauded. Suggests:	Comment: A range of possible uses and plantings will be explored through master planning including adaptive resuses of current facilities and other recreation opportunities. The overarching dark sky policies apply to all parks. The proposed sale of public park land in Belmont Park has been put on hold subject to the submission response received for this draft Plan consultation.	No change to draft Plan

Submissi	Name	Submission summary	Officer comment	Officer recommendations
on			Noted / not accepted	No change to plan
number				Accepted – change identified
		 Designated areas for dark skies/ low light pollution and camping to see the night sky Possible Arboretum type plantings in Waihoura crescent area to showcase different plants Not selling park assets. I am supportive of the Trust I assist with their advocacy for retaining park assets such as houses rather than selling them off by GWRC for a quick gain or getting rid of an inconvenient problem. This park is too important to sully its boundaries with a diversity of owners who will inevitably have a different agenda unsympathetic with our own. 		
#69	Cameron Evans (Belmont Ratepayers Improvement Association)	Support: The vision and goals Restoring natural values, improving access, enhancing recreation and working with the community the Belmont ridgelines and heritage features such as the WW2 bunkers, and we favour retaining the views and expansiveness of most of these spaces. We also see value in reforesting the gullies and slopes below them, to enhance water quality, native plant and animal diversity, and arrest erosion. Involving the community in these projects is important, and we welcome the proposed 'master planning' approach and idea of working collaboratively on restoration and recreation projects. Also support proposed Kelson access improvements, removing the access limitations of grazing activities, We would like to see the beautification and restoration of the Major Drive entrance to Speedys Reserve.	Comment: The Major Drive entrance to Speedy' Stream area can be investigated during master planning. Possible Hill Road access changes to enable easier access to the bunkers for more people can be explored through trial or limited period openings.	No change to draft Plan
		see both merit and risk in the draft Plan proposal to allow vehicle access on upper Hill Road to a carpark near the Farm Hub. The advantage is to make the heritage and open landscape of the ridgeline much more accessible to young families, groups like preschools and walking clubs, and those with limited mobility. The disadvantage is the risk to recreationalists from vehicles on what is a narrow road, and security and vandalism within the Park. We suggest that the detail of this idea is worked through very carefully with the community to ensure		

Submissi	Name	Submission summary	Officer comment	Officer recommendations
on			Noted / not accepted	No change to plan
number				Accepted – change identified
		it is controlled appropriately. Perhaps a trial period should be considered.		
#72	Zoe Carew, age nearly 10 (on Monday)	I am Zoe Carew from Belmont School. I live in Hill Road next to Belmont Regional Park. I am a Climate change activist and I have been to three Climate strikes. I like that Climate change is part of the vision for parks in your plan. In the park I want to see fewer animals because the animals make gases that contribute to the emissions in the atmosphere. We need to stop these emissions now. Instead, I want more things that reduce emissions like more native forest and wind turbines in the park. I also want our forests to be happy and healthy with plenty of birds nesting in the trees and more geckos and skinks. And no pests like stoats, rats, possums and hedgehogs. I saw kiwi on Kapiti Island and that makes me think that I want to have kiwi in the park one day. Fish are important too because they are native species and they are in danger. Attached is a letter I wrote last year, but I haven't yet had a reply. I would like a new track to Kelson and I have a friend in Kelson with a dog to visit. Her name is Delia and her dog's name is Sam. I would like to sometimes bike and sometimes walk there.	Comment: Master planning processes will provide a key opportunity for Greater Wellington to engage with local schools and residents close to parks and seek their input and ideas for a range of positive changes which they can help to realise.	No change to draft Plan
#86	Caitlin Carew	I support the overall direction of the Parks Network Plan, and thank councillors and council staff for developing such a visionary document. My personal vision is for a park where recreational opportunities, nature restoration, outdoor education and community involvement are prioritised. Right now that doesn't feel the case. My experience of the farm is dampened by the feeling that indigenous nature is nearly entirely absent here. Moreover, it's clear that nature is being actively damaged in places – for example in the stretch of road between the Hill Rd gate and the farm house, I've seen stock in the stream and evidence of stock damage to the stream banks, and instead of riparian planting, evidence of gorse spraying which kills off any native seedlings being sheltered by the gorse.	Comment: Undertaking broad-scale restoration with land use change and improving public access and freshwater quality are core directions of the draft Plan.	No change to draft Plan

Submissi	Name	Submission summary	Officer comment	Officer recommendations
on			Noted / not accepted	No change to plan
number				Accepted – change identified
		Future of farming in Belmont It seems wrong to me that a huge chunk of our ratepayer-funded park, preserved for recreation and nature protection under the Reserves Act, is run as conventional sheep and beef farm with aerial top-dressing, helicopter spraying, erosion of steep slopes, sediment pollution, and cattle able to access streams in some areas. Our beautiful and popular swimming hole under the waterfall, accessed via the track at 132 Hill Rd, is always slightly cloudy. There are very few native fish in Belmont stream, in stark contrast to Korokoro stream. The council is not to my knowledge monitoring the health of Belmont and Speedy's streams downstream of the farm. If water quality and its impacts on native species and human health matter, it needs to be measured. Supports phasing out grazing but maintaining some open space around historic assets and hill tops for balance. Supports dog walking on leads through the farm and new tracks to connect Kelson and Hill rd as well as vehicle access to the top of hill road so that young families, the elderly and disabled members of the community can access the historic assets and stunning views without a 3- 4km uphill walk along what is		
#13,	BAMBA, Mike	frankly a pretty boring farm road. This is a re-submission of what we submitted in the pre-consultation	Comment:	No change to draft Plan
#258,	Duoba, Rod	phase of drafting the plan 2 years ago. We're really pleased that our		The strainge to didit i lair
#275,	Walsh, Paul	submission's proposals are reflected in the draft plan and look forward	BAMBA proposals are included in the draft Plan	
#324,	Clarke, Dan	to developing these further.	as per A170, A188, A189 and Map 9.	
#344,	Forster, Chris	In addition they propose:	Detail of proposed changes to be determined	
#346,	Rowley, Rob Lee,	To build a trailhead shelter, map kiosk and bikewash facilities at	through planning processes including AEE and	
#355,	Brendan , Harry	the Woolshed. Identified as A170 in the draft Plan	master planning encompassing the Stratton	
#350,	Monk, David	Trail development as proposed in A188 and Map 9 in the draft	Street MTB hub.	
#353,	Smith, Steve	Plan.		
#363,	Young, Fraser			
#365,				

Submissi on number	Name	Submission summary	Officer comment Noted / not accepted	Officer recommendations No change to plan Accepted – change identified
#366, #371	Handley, Tony Brindle			
#129, #130	Jay Rowley, Sharon Lapwood	I would like to see further Mountain Bike trail development within the area. The sport has grown massively and Lower Hutt has a large user base, particularly on the western hills. BAMBA have put a lot of time and effort into existing trails within the limited area. Expanding trails to Belmont Trig will compliment the existing network. GWRC should prioritize building mountain bike tracks as a recognition that increasing interest in mountain biking is bringing more people	Comment: Multiple submissions in support of MTB in Belmont.	Noted
#155	Benno	outdoors. Sorry unsure if this was mentioned but please keep dog free. We already have enough problems with dog poo bags and poo left on ground outside of current farmed area. Please keep them out I love running in the Belmont Hills and love it more where there are no dogs	Comment: Some area of park are dog free including all of Battle Hill	No change to draft Plan
#291, #302 Sose Annadale	Wendy Barry	Also please consider easy mountain biking tracks in the Cannons Creek side of Belmont regional park as lots of our kids in Porirua east are riding on school tracks now and would love to have someone close to home to ride. I would like to see easier access bike tracks in the Cannons Creek side of Belmont Regional Park for the kids of Porirua east. Not all bike tracks should be set at an advanced level if our children and families are to access them there needs to be a scaffolded approach - beginning, medium and advanced skill tracks for whanau and community to use.	Comment: Opening the main entry at Waihoura Crescent to the public is identified as key action. Developing tracks for a range of different users and abilities is a key part of the master planning process proposed. Greater Wellington's Sustainable Transport team also work in this area.	No change to draft Plan
#296	Jonathon Ravens	The main public access from Dry Creek, is up Buchannan Rd, to Boulder Hill. The views are great, the surrounding bush is often great, but it's still a very disappointing 4WD track. Great for bikers, but not very rewarding for walkers. I would really love to see a new trail put in so that walkers/runners can access the top of the hill, and experience the best forest experience that we can offer. There is, I think, huge	Comment: To be considered through master planning	No change to draft Plan

Submissi	Name	Submission summary	Officer comment	Officer recommendations
on			Noted / not accepted	No change to plan
number				Accepted – change identified
		potential for a low-impact trail (not a wide gravel path) that can lead the public up through the nicest bits of the bush, to the top, and avoiding as much of the 4WD track as possible. And I'm very happy to be part of a planning group to work out the best way to do this, and to help with volunteer work in getting it done in practice. If we made this a community project (like much of Makara Peak) it would not have to cost a lot. However one option could be to start with an elevated walkway from the current end of the waterfall track, leading into the valley beyond (a bit of hidden gem) and then SW up the valley side that really would be a gem for Wellington region's people.		
#386	Chelsea Koelman	Thank you for engaging with the community on such a massive topic. Regardless of how many feedback submissions you receive, the effort you have gone to encouraging people to have their say has been huge. Belmont Regional Park is my local Park and as far as I know there are only a handful of frequent horse riders who use the park. Very rarely do you ever see anyone who isn't a local horse riding in the park. I'm not sure whether it is because they don't know about it, are unsure how to navigate the vast area or simply are unsure where to safely park a horse float/truck. This is an area that could be greatly developed to promote more use of the park to a wider group of horse riders around the region. The main issue I can see facing potential new users would be parking — safe, easy to access parking for the horse float/truck. When you are out riding, all your valuables/gear stay in the vehicle, so feeling confident that it will still be there when you get back is very important. More signage for new users around access points, tracks, no-go zones would definitely be required.	Comment: The track maintenance issue will be passed on to maintenance teams. Horse riding permit vs access system addressed in other submission commentary.	No change to draft Plan

Submissi on number	Name	Supports streamlined access but not a permit for horse riders. Supports access improvements with consideration of key issues such as narrow roads I actually think this could really help make the park more user friendly but do understand that it would pose it's own issues around controlling access etc There is one track in particular that is in dire need of repair /maintenance. This is the Bridleway Middle Ridge loop track. I like the push to have more 'story-telling' within the parks. I'm in favour of continuing to farm area's of the park where it can be done in a environmentally friendly way.		Officer recommendations No change to plan Accepted – change identified
		KAITOKE		
		Referenced in other submissions		
		EAST HARBOU	R	
#120, #122, #376	Shane Wetzel, Kalif Fitzpatrick, Barrie Wallington	Rata ridge (Wainuiomata) is a good example, the current trail could be extended which would benefit everybody. There will be minimal impact on the local eco-system as it is proposed to be a hand-built trail with minimal actual building, and will be able to be aligned easily to avoid high-value flora	Comment: The MTB area for the park is currently the Wainuiomata side of the range	No change to draft Plan
		I would like to see the Rata Ridge track extended for mountain bikes, this would avoid riding on the 4wd track where the possibility of a collision with pedestrians is high		
#237	Suzanne Levy	Parangarahu Lakes Given that access to recreation is important, I would like the vehicle movements along the road between Burdens Gate and Pencarrow lighthouse to be reviewed, in particular with reference to the transit buses used by Pencarrow lodge to transport cruise ship passengers (not at the moment thankfully) to and from their lodge. These buses can ruin		No change to draft Plan

Submissi on number	Name	Submission summary	Officer comment Noted / not accepted	Officer recommendations No change to plan Accepted – change identified
		a nice walk or bike ride, they are too big and the road is not suitable for them and cyclists at the same time.		
#239	Pamela Hyde	We need concerted action to control plant pests such as asparagus scandens. This weed is rife in the East Harbour Regional Park and is becoming a major problem. I haven't seen any sign that GWRC is going to take this challenge on. Not to do so will have major future consequences for the flora and fauna of this park. Please tackle the hard plant pest problems. Yes, they are hard to solve and need creative, concerted action. Teams of volunteers may assist. Please move from too hard and do nothing re asparagus scandens	Comment: Managed through KNE programme work in liaison with community groups	No change to draft Plan
#248	Wainuiomata Natural Heritage Trust, Gary James	'how this is going to be achieved using current CAPEX was not explained. we support increasing CAPEX for the following Wainuiomata Recreation Area and East Harbour/Baring Head by 25% for the first 5 years and 15% each there after'. Supports a range of actions in the draft Plan. A201: strongly support the implementation of KNE plan priorities to minimise pest plant and animal threats by increasing the CAPEX to expand contract hunters and trapping/bait station lines.	Comment: Funding subject to LTP and Annual Planning processes	No change to draft Plan
#295, #89	No name, John Atkinson	the top of Cheviot Rd to the Pt Howard Play Centre car park is a better approach, as it winds more gently up the hill)& more natural ones. Please retain the Hawtrey Ridge as a route, and Gollans Valley as a Wilderness Area. Does not support tracks in upper Gollans Valley. Supports a marked route across the park to Wainuiomata	Comment: The draft plan identifies actions to create some easier tracks	No change to draft Plan
#358	Russell Garlick	A230 - Improve riding experience on southern part of Rata Ridge track. I would question why this needs to be pushed out to the Medium term. The community has been working closely with regional council on a plan for a trail that is sensitive to the conservation values of the area and would greatly enhance the experience, creating a destination track. The extension would re route the trail away from a fire road that is a poor riding experience and dangerous for other users. A233 - If the	Comment: Suggestions noted. Details to be determined through operational planning processes considering Appendix 1. Guidance for trail development.	No change to draft Plan

Submissi	Name	Submission summary	Officer comment	Officer recommendations
on			Noted / not accepted	No change to plan
number				Accepted – change identified
		extension of the track mooted in A230 is brought forward, then there		
		will be less pressure on the rest of the track and braiding of the trail as		
		riders seek alternative lines. Propose that these to initiatives are		
		executed at the same time as part of the same programme of work.		
#107	Jane Curtis, park	Concerned about fire threat to assets and private land from people	Comment:	No change to draft Plan
	neighbour	smoking, drought, beach fires, stolen car fires, people camping, glass	A range of measures to minimise fire threat are	
	Baring Head and	from people having a picnic.	proposed including development of fire	
	Parangarahu	Concerned about unauthorised access through her property with	response plans and restoration plans to plant	
	Lakes	people looking for Baring Head tracks	non-flammable native species.	
		The public don't take any notice of signs (maybe a few) or shut gates.		
		Videos should state there is privately owned land in the area beyond		
		the regional park.		
		Rabbits are a problem for banded dotterel		
		Stock <u>should</u> be grazed at Baring Head. Sheep and young cattle if no		
		cows allowed. Grazing will also keep the weeds down. Doesn't want to		
		see the park area on the Wainui coast road restored as it would be a		
		fire risk and is essential for farming.		
#387	Dave Bamford	congratulations on an excellent draft plan. I am supportive in principle	Comment:	No change to draft Plan
		of your proactive approach to providing a range of recreational	Support noted.	
		opportunities for visitors.	Datail of changes to treate will be determined	
		The form of the control of the contr	Detail of changes to tracks will be determined	
		The issue concerning public access on the coast road from Burdens Gate		
		to Baring Head will hopefully be resolved in the next few years. Your	considering Appendix 1. Guidance for trail	
		proposed visitor facilities at Baring Head are excellent.	development and AEE process.	
		Trying to ensure that there is a mix of facilities around the coastal areas	A range of overnight accommodation options	
		is important.	will support a range of different experiences.	
		 If there were cottage accommodation as planned at Baring Head this	The draft Plan allows for investigation of	
		could be complemented by commercial accommodation on land owned	camping options in Baring Head park to	
		by your neighbours to the north of Baring Head. Your proposal for the	support the Remutaka Cycle Trail and	
		Parangarahu Lakes area A241 is strongly supported.	compliment lighthouse cottage	
		r urungurunu Lukes ureu A241 is strongiy supporteu.	accommodation, when access over private	
		The tracks in the vicinity of Point Howard are the primary reason for my	land is facilitated.	
		submission.		

Submissi on number	Name	The idea of an easy cycle trail A231 is excellent. The Simon Kennett report of 2015 is an excellent basis for this proposal. The best option appears to be 151 which I support. This is the track that would go from the water tank, skirt the western side of the gorse covered hills and	Officer comment Noted / not accepted	Officer recommendations No change to plan Accepted – change identified	
		meet up with the Wainui Saddle Track.			
		PAKURATAHI			
#377	Daniel Wordsworth	In the Pakuratahi Forest park, a new two way biker and walker track up Mt Climie would be more far more inviting than the 4x4 track that exists. And having an advanced walking and mtb track that starts at Mt Climie summit and follows the ridge north down to Goat Rock would create a half day to full day loop that would be a big name track in the Wellington track network. This would draw people from around Wellington and New Zealand to the park and Upper Hutt. Another plus would be setting up pest trap lines along the new tracks to be checked by volunteer groups such as Pest Free Upper Hutt.	Comment: The current Mt Climie access is considered to be sufficient for public use at this stage. However the Track Assessment criteria in Appendix 1 provides guidance for considering future proposals. Additional pest trap lines do not require management plan authorisation to progress and can be discussed now with biosecurity officers.	No change to draft Plan	
#76	Gordon George (NZDA Hutt Valley Branch)	Advocate for Provision for an additional rifle range facility to be created elsewhere in the Park Network. We request that where Parks contain compatible land uses that those Plans note the potential for future rifle range activity should suitable areas be identified. We see this as a long term goal of the club and wish that plans are enabling of the potential usage and don't preclude it through omission.	Comment: The club's activities require remote or highly shielded noise sites to minimise impacts on people and native wildlife. This requires detailed investigation and cannot be foreseen in a site specific way at this stage. The club should continue to work with UHCC, GW and others in their future development plans.	No change to draft Plan	
	QUEEN ELIZABETH PARK (QEP)				
#47	Ngati Haumia Ki Paekakariki	We are writing this submission on behalf of Ngati Haumia Ki Paekakariki for the consideration of the Queen Elizabeths Parks plan.	Comment: Budge house interest is known. Iwi partner Ngāti Haumia Ki Paekākāriki interests and	No change to the draft Plan	

Submissi	Name	Submission summary	Officer comment	Officer recommendations
on			Noted / not accepted	No change to plan
number				Accepted – change identified
		 Vested interest in the Budge house and propose establishment of Marae/Papakainga Urupa extention and more convinient access. Allocate a set of keys specifically for Ngati Haumia Ki Paekakariki to access all gated areas of the Park Sign posting for Wainui Pa Restoration of the original wetlands and Wainui stream to enhance the natural habitat for growth. I.e. York Town Lagoon Haumia specific Tohu he maumahara Weir to be improved to promote the breeding and migration of fish and fresh water life. Usage of the building, currently being utilised by the Paekakariki Surf 	wishes for operational changes will be addressed directly with them outside planning processes. Wetland restoration, freshwater and fish passage improvement works are signalled in the draft Plan. The current Paekākāriki Surf Club building is structurally unsound and to be replaced in inland location.	
#113	PETITION	Club. Restore all the Queen Elizabeth Park wetlands	Comment:	No change to the draft Plan
Signed by 699 people	QEP Friends	This is a joint submission to the Greater Wellington Parks Network Draft Plan, which includes the management of Queen Elizabeth Park, a public recreation reserve on the Kapiti Coast. With respect to Queen Elizabeth Park, (QEP) we ask that Greater Wellington Regional Council (GWRC): · does not graze or farm any peat or peaty land; · that GWRC rewet all of the peatlands - up to 200ha - as soon possible; and · assist the wetlands to restore themselves. We ask that all drains be partially and sufficiently blocked immediately to stop emitting carbon and allow the wetlands to start their recovery	Ceasing stock grazing and restoring wetlands	No change to the draft Flan
#3, #4, #5, #6, #7, #9, #10, #139,	Jennifer Vinton, John Groombridge, Vanya Howell- Kress, Terry Kennaway,	Asks that Greater Wellington Regional Council (GWRC); • does not graze or farm any peat or peaty land within the park, • that GWRC re-wet all of the peatlands as soon as possible and • assist the peatlands to restore themselves to wetland.	Comment: Ceasing stock grazing and restoring wetlands are key shifts in managing regional parks. A number of actions in the Plan support this.	No change to draft Plan

Submissi	Name	Submission summary	Officer comment	Officer recommendations
on			Noted / not accepted	No change to plan
number				Accepted – change identified
#311,	Claire and Andy Dowling, Geoff Scrase, Nargaret Jeune, Abbie Spiers, Guy Burns	immediately to allow the wetlands to start their recovery and stop		Accepted change dentined
		I would like to see a wetland restored in Queen Elizabeth Park where grazing has totally ravaged the park and introduced plants have replaced the native vegetation (for the purposes of grazing). I'd like to see a definite commitment to ceasing grazing on the wetlands of Queen Elizabeth Park ASAP and restoring the entirety of its peatland and stream system - this could be done even if the stream is bringing nutrients in from farmland above, by utilising mass planting of wetland plants to absorb nutrients at entry, before the water flows through the		
		peatland and out to sea. (See the new stormwater wetlands at Belmont where drains flow into the Hutt River, as an example.) . Stock should be immediately withdrawn and long grass is not a problem for fires, as shown by long grass which backs onto the Raumati South residential area		
#8	Stuart and Libby Thurston	Returning Queen Elizabeth Park to wetlands My comment on this plan is that it has ecological merit. However, it comes at significant regional council cost and thus: 1. Should only be done if wetland boardwalks cross it to enable the public to see the wildlife and to go for pleasant walks; and	Comment: As above. Trails to enable people to view birds and experience restored wetland are a key consideration in the proposed master planning process.	No change to draft Plan

Submissi	Name	Submission summary	Officer comment Noted / not accepted	Officer recommendations No change to plan
on number			Noted / not accepted	Accepted – change identified
		2.The total cost is not considered to be the regional councils contribution to only the Kapiti Coast as it is basically being done for the good of the environment and a contribution to global warming mitigation: and as such everybody in the Wellington region benefits equally. Historically, Kapiti coast has been short changed by the regional council and it needs to do more to benefit the locals recreation opportunities.		
#28	Briar English	I am writing as an individual, based on my experience as a Friends of Queen Elizabeth Park trustee. I fully support the Friends' submission and have only one individual request: That the council inquire into a destructive and patronising culture in the Parks department that has jeopardised and undermined valuable community work. In the past five years the Friends have consistently come up against some parks staff who have a "we know best" attitude in the face of compelling evidence that proves they don't. This is certainly not evident in other departments of the council. Some in Parks also appear to have an agenda to support agriculture in regional parks ahead of restoration and public access. This has been tiring and stressful for a group of people who work long hours for no reward other than seeing the park restored to a natural space accessible to the public, which is its legal status. The Friends' work and commitment should be highly valued and encouraged in the parks planning. For the past five years we have been treated as adversaries and we have anecdotal evidence that we	Concerns noted. The Way we work goal of the draft Plan focuses on supporting collaborative working relationships with volunteers and others. This a key focus area.	No change to draft Plan
#32	Bryce Pender	I would love to see the Park Plans allow for the development of a Regional Community/Recreation/Heritage Hub in the field next to the Tramway Museum and suggests: . - Omnibus Society and kindred groups (Operating Bus Museum) eventually linking in with WTM, possible extensions to a new Railway Stn at McKays Crossing and down to the beach. Car Clubs, - Historic Trucks/Equipment - Heritage (Regionally Important) Buildings. Including possible Function Centre. Recreation Groups requiring sizeable site footprints.	Comment: The Tramway Museum site is former peat wetland and already subject to flood mitigation work. Whilst some concessionaire expansion may be appropriate and complimentary, it would be subject to full AEE process and assessment.	No change to draft Plan

Submissi on number	Name	Submission summary	Officer comment Noted / not accepted	Officer recommendations No change to plan Accepted – change identified
		Museum Groups such as Printing Museums, Traction Engine Museums, Military Vehicle Groups, Aviation Groups - Sports Groups, Archery etc - Marching Groups - Small local artisan businesses I think the possible list is almost endless.		
#43	Karen Brooking	Does not support aerial spraying of weeds. It's been proven that wetting the feet of gorse and blackberry through Wetlands negates the need for such spraying. I've also observed that this type of spraying is not successful long term, the weeds continue to grow back. It's a very expensive and temporary measure, can't help feeling it's a bit of excitement for the current Head Ranger. Given the stance that GW have taken re Climate Change, it flies in the face of responsible practice.	CommentL Noted, restoration work will include weed management planning and work.	No change to draft Plan
#222	Diana Caird	Can I suggest that a dog park, similar to the Groynes in Christchurch is added to the plan for Queen Elizabeth Park. A large park with some fun natural features may assist in keeping dogs better controlled in the rest of the park. A "restricted" area, similar to that at the Plimmerton dog park would be useful too.	Comment: To be considered through master planning processed	No change to the draft Plan
#41	Peter Kiernan	Overall, I agree with the recent proposal to move away from farm grazing to ecological restoration. I am pleased to hear that GW intends to restore the grazed peat land back to natural wetland. I have a strong preference for the peat land to be restored with flax and raupo and other similar species. I don't want to see new areas of swamp forest (tall trees) to preserve the open vistas. I think recreational horse grazing is an appropriate use of the park. This is because the park has the status of a Recreation Reserve. I think all parks should have annual checks on all the streams within the parks, this would ensure there is adequate fish passage. Where there are blocks to fish passage then I think fish ladders and spat ropes should be installed.	Comment: Refer proposed changes re fishing rules	No change to draft Plan
#45	Peter Brooking	I. I support the complete ban of agrochemical farming from Parks	Comment:	No change to the draft Plan

Submissi on number	Name		Submission summary	Officer comment Noted / not accepted	Officer recommendations No change to plan Accepted – change identified
			2. I support the immediate Wetland/peatland rewetting by the most expedient means possible. This would be the blockage of the man made drainage ditch network currently and continuously draining the QEP peatland- as we vacillate the need increases. 3. Support public access and equestrian access to far more areas than are currently available of this (Our) Public Reserve.	Agrichemical use is determined through other Greater Wellington policies Wetland restoration is identified as a key action in the draft Plan along with access improvements.	
#61	David Low Kapiti	Yockney, Carbon		Comment: Improving access to and within parks, restoration and responding to climate change are key directions of the draft Plan.	No change to draft Plan
			We urge Greater Wellington to strongly consider how it can contribute to improving access to regional parks through its public transport planning, and through working with other agencies to improve walking and cycling routes between regional parks and nearby public transport hubs and population centres.		
			Climate change. We also agree with using the opportunity of our regional park spaces to contribute towards reduction of emissions and to support Greater Wellington's carbon neutral goal.		
			Setting a clear example by reducing farming activities on regional park land and restoring indigenous flora is a leadership role that Low Carbon Kāpiti wants to see Greater Wellington continue to take on.		
			Queen Elizabeth Park		
			We agree with the shifting of focus for Queen Elizabeth Park to restoration. Restoring wetlands has significant benefits for reducing carbon emissions, and we urge Greater Wellington to continue it's current rapid phased approach towards restoring more of the park's previously grazed area to wetland and dune forest status.		
			We support the development of a park-wide blueprint master plan, beginning in late 2020, to ensure local communities and users can input		

Submissi on	Name	Submission summary	Officer comment Noted / not accepted	Officer recommendations No change to plan
number #90	Ellen Soulliere	on the future of Queen Elizabeth Park in detail, and agree with Greater Wellington's proposal to make this approach science-led and reflective of mana whenua heritage and community aspirations for the park. The almost total omission of any reference to farming is significant.	Comment:	Accepted – change identified No change to draft Plan
		Much of the land that is now part of Queen Elizabeth Park has been farmed for well over a century. The efforts of the early farmers on this land are well documented. Beetham Pastural, the most recent holder of the farm lease, undertook extensive research on the soil types in various areas of the Park, complementing work previously done by Peter Hanford. This work should be acknowledged and built on in the future. The few rather unspecific references in other sections of the Draft Network Plan refer to "grazing", rather than "farming". Supports wetland restoration but concerned about risk of flooding Asks why no reference to previous plan vision or sustainable land use plan for farming Suggests natural dune retreat should not be the policy, farming operations allow people to see farm animals and operations in a safe rural environment. Supports retention of investment in fencing An investment of hundreds of thousands of dollars and thousands of hours has already been made in the excellent fencing of the paddocks in QEP. If farming, including grazing, is to operate at any level there, this investment must be maintained	Largely superseded documents are not referenced here but remain available on the GW website. The farm operational area has been largely closed to the public for safety purposes and to allow stock movements. The Reserves Act allows for grazing but not farming. This was clarified by Forest and Bird in legal guidance.	
#91	Pamela Douglas (Eventing Wellington)	Supports continuing a farming and equestrian activities, open spaces for recreation activities, and suggests prioritising protection of open space to maintain pasture and weeds.	Comment: Draft plan policies do not preclude some ongoing grazing activities. Refer 17P. Equestrian activities such as eventing and pony club are compatible with the park's purpose provided impacts are minimised. Master planning processes will help further define areas for ongoing maintenance of open space.	No change to draft Plan
#303	Mike Alexander	True original restoration to QE Park can occur by winding back the County of Hutt Drainage Scheme(1901-1906) and the Paraparaumu	Comment:	No change to draft Plan

Submissi on number	Name	Submission summary	Officer comment Noted / not accepted	Officer recommendations No change to plan Accepted – change identified
		Drainage Scheme (1935-38). These schemes drained most of the wetlands and all the Lagoons in the park. Referring to the parks network plan, page 161, it states "by mid 1800s the wetlands had been drained". This is incorrect. The other major change to the wetlands area was caused by the peat fires in the early 1960s.	Historic images and documents will be important information to inform master planning and wetland restoration.	
		These fires closed the main highway for long periods (see local papers at the time) and resulted in over 100,000 cubic yards of peat being burnt. The peat fires resulted from the drainage schemes above, drying out the peat and subsequent combustion.		
		The 1881 railway construction plans (found in rubbish bin at wgtn railway station mid 1980s) show what environmental changes this rail line made to the park. This detailed information is of the highest importance today. The original landforms of dunes and peat marshes still exist. With water returned we are not creating something new, but recreating the past environment. The key environmental item is restoring the Yorktown Lagoon. This shall lead to the correct water table level being present across the park land.		
		The Yorktown Lagoon as detailed on the topo map dated 1942 covers an area of over 20 hectares (with 9 Islands) and holds over 500 million litres of water. This Lagoon if returned would provide a major fire break across the park land. The Yorktown Lagoon also gives major climate change and environment benefits. Also a major opportunity for recreation.		
		I would like to see the park direction changed so as to rely on the correct facts of the past. This would solve many environmental problems and give direction. I have consulted with Ngati Haumia k Paekakariki and they are in full support of this submission.		
		WAINUIOMAT	A	
#21	Judith Stephens	I wish to fully support the above plans for the Wainuiomata Recreation Area. I would also like to highly commend Ricky Clarkson, Ranger, for	Comment: Support noted	No change to the draft Plan

Submissi	Name	Submission summary	Officer comment	Officer recommendations
on		,	Noted / not accepted	No change to plan
number			,	Accepted – change identified
		being so approachable, knowledgeable and willing to pass on		
		information regarding the area.		
		- Showcasing and interpreting the parks' dark sky and stargazing		
		opportunities. Developing a night sky education museum		
		- Master planning with community to develop a landscape plan for the		
		entry area with picnic facilities, nature play, good river access.		
		- Make the water supply buildings more attractive with educational		
		murals		
		- Lower Dam area enhancements including more storytelling		
		- New loop track to the Lower Dam		
		OTHER		
		WAIRARAPA		
#132,	Joe Howells, Jack	The Wairarapa area deserves more attention in the Regional Parks	As per submission #1	Accepted as per as per
#265,	Sheppard, Ellen	strategy		submission #1
#335	Blake	There are opportunities to create one or more Regional Parks in the		
		Wairarapa - in particular the Hiwinui Forest becoming a Regional		
		Park and being eventually allowed to revert to Native Bush should be		
		included in Regional Parks planning by GWRC.		
		Wairarapa Moana is supertrophied and is the jewel in the crown of the		
		Greater Wellington Region. Please help protect this sacred space.		
#134	Stevens	The Wairarapa consists of what, two thirds of the land mass of GWRC,	As per submission #1	Accepted as per submission #1
		population of 45,000 and growing. The playground of many		
		Wellingtonians but lacking in Regional Parks.		
		Hiwinui Block is relatively close to Martinborough currently public		
		access is prohibited, in the past management allowed access. The		
		Hiwinui Block could easily provide an opportunity for the GWRC to		
		firstly explore the possible inclusion of the block into the Regional Parks		
		Plan. In the first instance access doesn't necessarily mean funding		
		public facilities, there are many examples of public access into forestry		
		blocks without providing a lot of infrastructure. Access would be closed		

Submissi	Name	Submission summary	Officer comment	Officer recommendations
on			Noted / not accepted	No change to plan
number				Accepted – change identified
		during forestry operations. The recreational benefits are many and		
		would not require significant funding if the level of expectation was		
		pitched correctly and explained.		
		The Aorangi Trust, chaired by Clive Paton is doing a great job in the		
		preservation of flora and fauna. There are areas of the Hiwinui block		
		that are not planted in pine that could be enhanced to improve native		
		regrowth and water quality. Thank you.		
#147	David Boone,	Identification of the long term aspirations for Regional Parks in the	Refer response submission #1	No change to the draft Plan
	GW officer, Land	Eastern two-thirds of our Region. Is there any intent to look into		
	Management	opportunities for Wairarapa Parks, or will are Regional Parks continue		
	team	to serve one-third of our Region?		